

City of LA Southeast Los Angeles STUDY AREA PROFILE

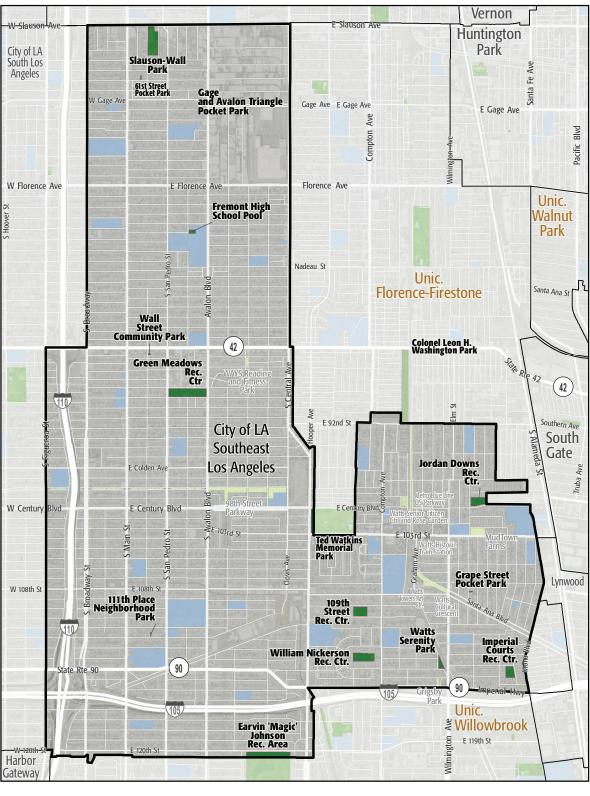
STUDY AREA ID #163

- BASE MAP
- PARK METRICS
- WHERE ARE PARKS MOST NEEDED
- AMENITY QUANTITIES AND CONDITIONS
- PARK NEEDS FRAMEWORK
- PROJECT COST ESTIMATES
- PROJECT REPORTING FORM
- COMMUNITY ENGAGEMENT FORM



STUDY AREA BASE MAP





City of LA Southeast Los Angeles

Existing Park Existing School Other Open Space

Existing Park Outside Study Area

PARK METRICS



PARK LAND: Is there enough park land for the population? 169.1

PARK ACRES within study area



PARK ACRES PER 1.000

The county average is 3.3 park acres per 1,000

PARK ACCESSIBILITY: Is park land located where everyone can access it?

of population living WITHIN 1/2 MILE of a park

The county average is 49% of the population living within 1/2 mile of a park

PARK PRESSURE

How much park land is available to residents in the area around each park?

109th Street Rec. Center (3.18 Acres) 0.91 park acres per 1,000

61st Street Pocket Park (0.12 Acres) 0.02 park acres per 1,000

Earvin "Magic" Johnson Recreation Area (98.72 Acres) 8.72 park acres per 1,000

Gage and Avalon Triangle Pocket Park (0.16 Acres) 0.05 park acres per 1,000

Green Meadows Rec. Center (7.64 Acres) 0.45 park acres per 1,000

111th Place Neighborhood Park (0.09 Acres) 0.01 park acres per 1,000

Col. Leon H. Washington Park (12.62 Acres) 0.63 park acres per 1,000

Fremont High School Pool (0.64 Acres) 0.03 park acres per 1,000

Grape Street Pocket Park (0.12 Acres) 0.01 park acres per 1,000

Imperial Courts Rec. Center (2.43 Acres) 0.31 park acres per 1,000

Jordan Downs Rec. Center (3.14 Acres) 0.3 park acres per 1,000

Ted Watkins Memorial Park (27.67 Acres) 1.5 park acres per 1,000

Watts Serenity Park (1.13 Acres) 0.37 park acres per 1,000 Slauson-Wall Park (6.98 Acres) 1.38 park acres per 1,000

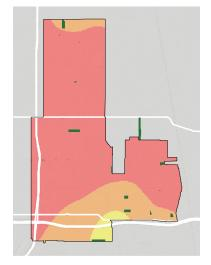
Wall Street Community Park (0.1 Acres) 0.01 park acres per 1,000

William Nickerson Rec. Center (4.33 Acres) 0.78 park acres per 1,000

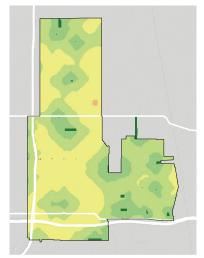
WHERE ARE PARKS MOST NEEDED?

+

PARK ACRE NEED

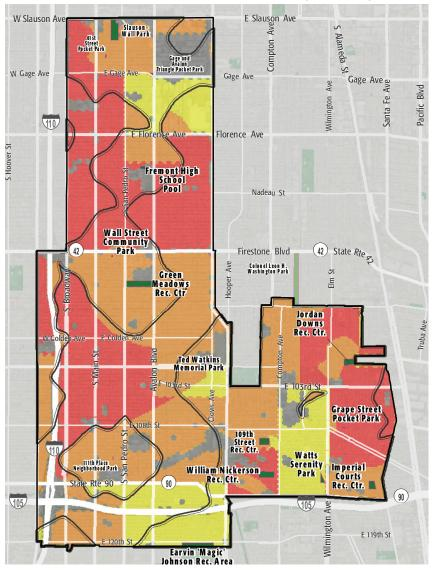


DISTANCE TO PARKS



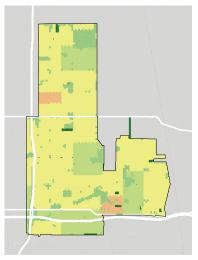
= PARK NEED

*Calculated using the following weighting: (20% x Park Acre Need) + (20% x Distance to Parks) + (60% x Population Density)

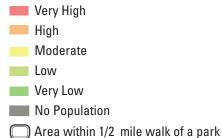


POPULATION DENSITY

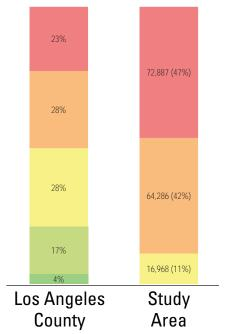
+



PARK NEED CATEGORY



HOW MANY PEOPLE NEED PARKS?



AMENITY QUANTITIES AND CONDITIONS

				Amenities																
Park Name	Condition	General Infrastructure Condition	Open Lawn/ Turf Area	Tennis Courts	Basketball Courts	Baseball Fields	Soccer Fields	Mulitpurpose Fields	Fitness Zones	Skate Parks	Picnic Shelters	Playgrounds	Swimming Pools	Splash Pads	Dog Parks	Gymnasiums	Community/Rec Centers	Senior Centers	Restrooms	Total
	Good											1								1
109th Street Rec. Center	Fair			1	1															2
	Poor					1							1			1	1			4
111th Place	Good																			0
Neighborhood Park	Fair																			0
	Poor																			0
	Good											1								1
61st Street Pocket Park	Fair								1		1									2
	Poor																			0
Col. Leon H. Washington	Good								1		2					1				4
Park	Fair			2									1				1			4
	Poor				1							1							5	7
Earvin "Magic" Johnson	Good																			0
Recreation Area	Fair																			0
	Poor			ļ			3		1		26	1							4	35
Fremont High School	Good			L																0
Pool	Fair			<u> </u>									1							1
. 301	Poor																			0

AMENITY CONDITIONS SUMMARY



109th Street Rec. Center



61st Street Pocket Park



Col. Leon H. Washington Park



Earvin "Magic" Johnson Fremont High School Recreation Area Pool



AMENITY QUANTITIES AND CONDITIONS

					Amenities															
Park Name	Condition	General Infrastructure Condition	Open Lawn/ Turf Area	Tennis Courts	Basketball Courts	Baseball Fields	Soccer Fields	Mulitpurpose Fields	Fitness Zones	Skate Parks	Picnic Shelters	Playgrounds	Swimming Pools	Splash Pads	Dog Parks	Gymnasiums	Community/Rec Centers	Senior Centers	Restrooms	Total
Gage and Avalon	Good								1			1								2
Triangle Pocket Park	Fair																			0
	Poor																			0
Grape Street Pocket	Good																			0
Park	Fair																			0
	Poor																			0
Green Meadows Rec.	Good											2								2
Center	Fair			2	2												1		1	6
	Poor					1						1	1							3
Imperial Courts Rec.	Good									1										1
Center	Fair											1								1
	Poor																1			1
Jordan Downs Rec.	Good											1								1
Center	Fair				1	1														2
	Poor																1			1
	Good																			0
Slauson-Wall Park	Fair																			0
	Poor																			0

AMENITY CONDITIONS SUMMARY



Gage and Avalon Triangle Pocket Park



Green Meadows Rec. Center

Imperial Courts Rec.

Center



Jordan Downs Rec. Center

AMENITY QUANTITIES AND CONDITIONS

											Ar	nenitie	es							
Park Name	Condition	General Infrastructure Condition	Open Lawn/ Turf Area	Tennis Courts	Basketball Courts	Baseball Fields	Soccer Fields	Mulitpurpose Fields	Fitness Zones	Skate Parks	Picnic Shelters	Playgrounds	Swimming Pools	Splash Pads	Dog Parks	Gymnasiums	Community/Rec Centers	Senior Centers	Restrooms	Total
Ted Watkins Memorial	Good					2			1							1	1			5
Park	Fair			4	1							2	1							8
T driv	Poor						1	1		1									3	6
Wall Street Community	Good											1								1
Park	Fair								1											1
T dik	Poor																			0
	Good								1	1	1	1								4
Watts Serenity Park	Fair																			0
	Poor																			0
William Niekorson Doo	Good																			0
William Nickerson Rec. Center	Fair				2			1		1		1								5
Center	Poor					2											1			3
	Good			0	0	2	0	0	4	2	3	8	0	0	0	2	1	0	0	22
Totals:		Fair		9	7	1	0	1	2	1	1	4	3	0	0	0	2	0	1	32
		Poor		0	1	4	4	1	1	1	26	3	2	0	0	1	4	0	12	60

AMENITY CONDITIONS SUMMARY



Park

Park

Watts Serenity Park



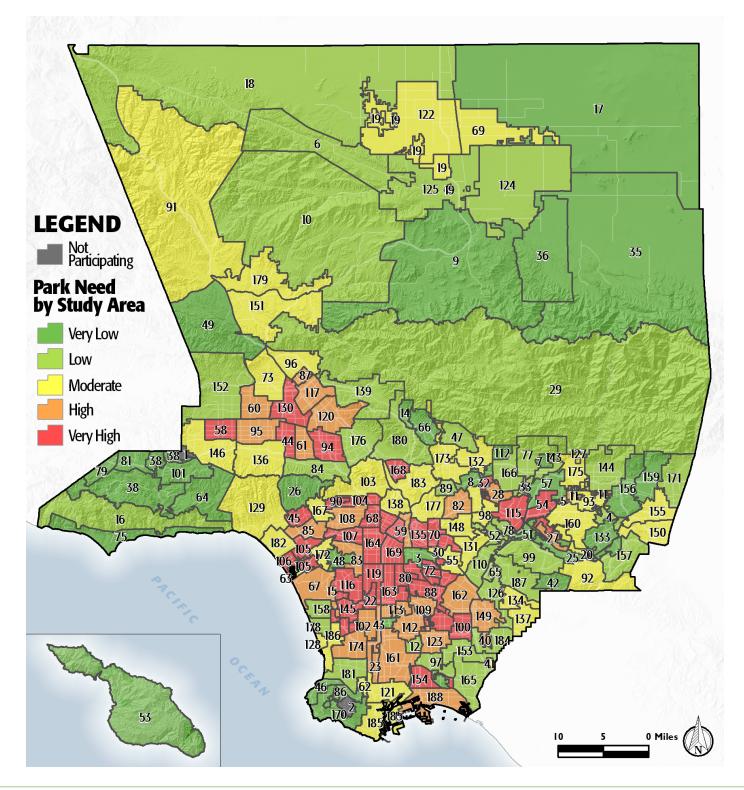
William Nickerson Rec. Center

Miles of trails inside parks:	2.3
Miles of trails outside of parks:	0

PARK NEEDS FRAMEWORK: COUNTYWIDE ASSESSMENT OF NEED

The results of the analysis of the park metrics were used to determine an overall park need level for each Study Area. Please refer to Section 3.0 Park Needs Framework of the main report for additional information.

City of LA Southeast Los Angeles (#163) has a very high park need.



PROJECT COST ESTIMATES



Study Area ID

\$180,201,632

163

Study Area:

City of LA Southeast Los Angeles

	Prioritized Projects		
Project Number	Project Description		Cost
1	Replace Multipurpose Field- Artificial at Green Meadows Recreation Center	er	\$2,290,000
2	Replace Infrastructure/General at Slauson Wall		\$1,660,000
3	Build New Park		\$5,079,330
	New Park Tasks: Land Acquisition Infrastructure/General Dog Parks Picnic Shelters	\$1,854,130 \$2,280,000 \$695,200 \$250,000	
6	Repair Restrooms at All Parks in Study Area		\$364,000
7	Replace Pools/Aquatic Facilities at Green Meadows Recreation Center		\$8,290,000
8	Repair ADA Walkway/Sidewalk Improvement at All Parks in Study Area		\$4,498,060
9	Replace Senior Center at Watts Senior Citizen Center		\$13,200,000
10	Replace Lighting- LED Conversion at All Parks in Study Area		\$1,841,499
	Study Area Total Costs		
	TOTAL COST FOR PRIORITIZED PROJECTS		\$37,222,889
	TOTAL DEFERRED MAINTENANCE*		\$142,978,743
	Replace amenities in "poor" condition Repair amenities in "fair" condition	\$136,815,499 \$6,163,245	

GRAND TOTAL

Each Study Area prioritized 10 projects. These project lists are not intended to supersede or replace any planning documents, nor to obligate the lead agency to implement these projects. For further discussion of projects, please refer to the "Potential Park Projects and Cost Estimates" section of the report.

*Does not include repairs or replacement projects listed as prioritized projects.



Prioritized Project Reporting Form

Please provide descriptions of the park projects prioritized during your Study Area's community engagement workshop. The details you provide will contribute to cost estimates that will be included with your projects in the final report of the LA Countywide Park Needs Assessment. Please be as specific as possible by providing all details that may have an impact on cost estimates (including quantities and acres where appropriate). Along with this form, please attach copies or scans of all voting forms presented at your engagement workshop.

Please return this form to robinson@parks.lacounty.gov no later than February 29, 2016

Project Name: Green Meadows Recreation Center - Synthetic Fields
Project Location (address, assessor's parcel number, or nearest intersection):

431 E. 89th St., Los Angeles, CA 90003

Project Type (choose one):

-	-	-	-

Repairs to Existing Amenities



Add/Replace Amenities in Existing



Park Build New Park or Specialty Facility (include acreage in description)

Brief Description of Project:

Replace existing fields with synthetic multipurpose fields.



2. Project Name: Slauson Wall - General Infrastructure Improvements Project Location (address, assessor's parcel number, or nearest intersection):

Slauson Avenue and Wall Street, Los Angeles, CA 90011

Project Type (choose one):



Repairs to Existing Amenities



Add/Replace Amenities in Existing Park



Build New Park or Specialty Facility (include acreage in description)

Brief Description of Project:

General infrastructure improvements including addition of restrooms, signage, parking lot, walkways, security lighting, park furniture, irrigation, vegetation/trees, and fencing/gates.

3. Project Name: New Park

Project Location (address, assessor's parcel number, or nearest intersection):

General vicinity of Main Street and 81st Street

Project Type (choose one):



Repairs to Existing Amenities



Add/Replace Amenities in Existing Park



Build New Park or Specialty Facility (include acreage in description)

Brief Description of Project:

Acquire 2 acres of land for picnic shelters and dog park.



4. Project Name: ADA Upgrades to Restrooms

Project Location (address, assessor's parcel number, or nearest intersection):

All Parks in Study Area

Project Type (choose one):



Repairs to Existing Amenities



Add/Replace Amenities in Existing Park

Build New Park or Specialty Facility (include acreage in description)

Brief Description of Project:

Upgrade all restrooms in the study area to meet current ADA standards.

5. Project Name: Green Meadows Recreation Center - Swimming Pool Project Location (address, assessor's parcel number, or nearest intersection):

431 E. 89th St., Los Angeles, CA 90003

Project Type (choose one):



Repairs to Existing Amenities



Add/Replace Amenities in Existing Park



Build New Park or Specialty Facility (include acreage in description)

Brief Description of Project:

Replace existing swimming pool.



6. Project Name: ADA Upgrades to Paths of Travel

Project Location (address, assessor's parcel number, or nearest intersection):

All Parks in Study Area

Project Type (choose one):



Repairs to Existing Amenities



Add/Replace Amenities in Existing Park



Build New Park or Specialty Facility (include acreage in description)

Brief Description of Project:

Upgrade all paths of travel and walkways in the study area to meet current ADA standards.

7. Project Name: Watts Senior Citizen Center - Senior Center

Project Location (address, assessor's parcel number, or nearest intersection):

1657 E Century Blvd, Los Angeles, CA 90002

Project Type (choose one):



Repairs to Existing Amenities



Add/Replace Amenities in Existing Park



Build New Park or Specialty Facility (include acreage in description)

Brief Description of Project:

Replace existing senior center building.



8. Project Name: Upgrade Security Lighting

Project Location (address, assessor's parcel number, or nearest intersection):

All Parks in Study Area

Project Type (choose one):



Repairs to Existing Amenities



Add/Replace Amenities in Existing Park

Build New Park or Specialty Facility (include acreage in description)

Brief Description of Project:

Increase and upgrade current security lighting to LED lighting.

9. Project Name:

Project Location (address, assessor's parcel number, or nearest intersection):

Project Type (choose one):



Repairs to Existing Amenities



Add/Replace Amenities in Existing Park



Build New Park or Specialty Facility (include acreage in description)

Brief Description of Project:



10. Project Name:

Project Location (address, assessor's parcel number, or nearest intersection):

Project Type (choose one):

Repairs to Existing Amenities



Add/Replace Amenities in Existing Park

Build New Park or Specialty Facility (include acreage in description)

Brief Description of Project:

If the projects reported on this form were subject to any type review process, please give a brief description of that process:

The projects listed above are not prioritized in any particular order. The projects are recommended following input from the community and the Department of Recreation and Parks' evaluation of recreational amenities.

Please return this form to rrobinson@parks.lacounty.gov no later than February 29, 2016





Community Engagement Plan

A Community Engagement Meeting must be held in each Study Area between December 1, 2015 and February 15, 2016. The meeting can be run by city staff or by a community-based organization of your choice. The meeting facilitator must attend one of three trainings. At the training, facilitators will receive all information needed to hold the meeting. To offset the cost of the Community Engagement Meeting, a \$2,500 stipend is available for each Study Area.

Please answer the questions below and return this form to Rita Robinson rrobinson@parks.lacounty.gov by October 15, 2015

Please tell us about your community engagement meeting: Date: 01/13/2016 Time: 6:30 PM Location: SOUTH LOS ANGELES SPORTS ACTIVITY CENTER 7020 SOUTH FIGUEROA ST LA, CA 90003

Accessible by public transportation

What translation services (if any) will be provided? Languages: Upon Request (with 72 hour notice)

Who will be facilitating your community engagement event(s)?

☑City Staff

Community-Based Organization. Name of CBO:

Please provide the contact information for the primary facilitator **and** any secondary facilitator (if applicable) that will be attending the mandatory training. You may have a **maximum** of 2 people.

Name: Kimberly Simonet	Name: Wayne Neal
Title: Recreation Supervisor	Title: Park Maintenance Supervisor
Address: 1670 PALOS VERDES DR N LOS ANGELES, CA 90710	Address: (310) 548-7675 wayne.neal@lacity.org
Phone: (310) 548-7675 KIMBERLY.SIMONET@LACITY.ORG	Phone: (310) 548-7675 wayne.neal@lacity.org
Email: (310) 548-7675 KIMBERLY.SIMONET@LACITY.ORG	Email: (310) 548-7675 wavne.neal@lacitv.ora

Please rank your preference for a mandatory facilitator training date. Space is limited at each training and spaces will be reserved based on the timely return of this form.

- 1 Monday--November 16, 2015 10:00am-12:00pm Roy Anderson Recreation Center
- 2 Tuesday--November 17, 2015 6:30pm-8:30pm Los Angeles County Arboretum
- 3 Saturday--November 21, 2015 10:00am-12:00pm San Fernando Park

Please describe how you will promote your engagement meeting (select all that apply):

Publicly posted notice	Canvassing
Mailers	Television/Radio
W ebsite	□Other
Social Media	

Please describe your attendance goal (# of attendees): ⁵⁰

Please provide any additional details related to your action plan for engaging the community:

The list of prioritized parks projects generated at the community engagement meeting is due to the County by **February 29, 2016**.