

City of LA Encino - Tarzana STUDY AREA PROFILE

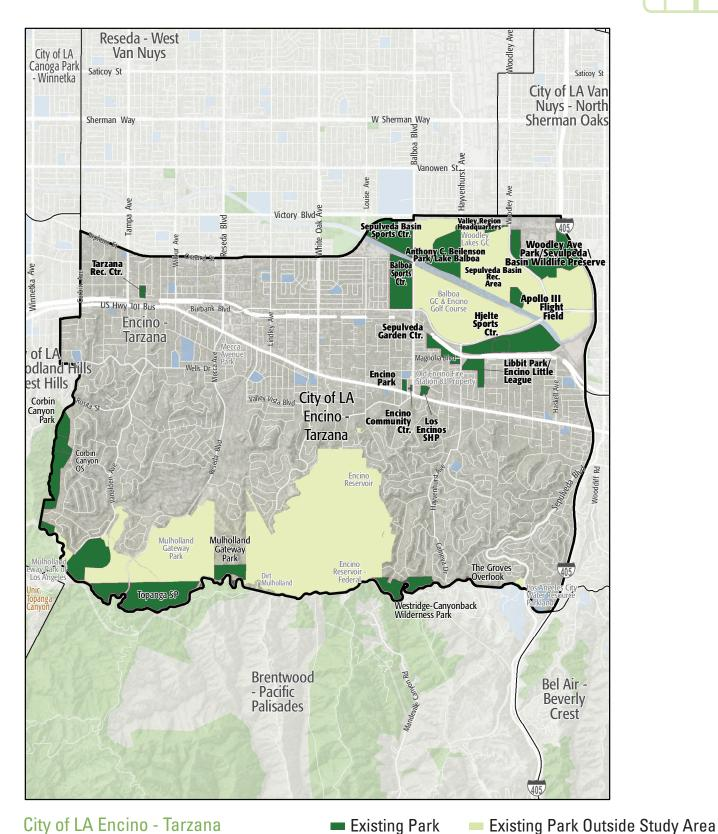
STUDY AREA ID #136

- BASE MAP
- PARK METRICS
- WHERE ARE PARKS MOST NEEDED
- AMENITY QUANTITIES AND CONDITIONS
- PARK NEEDS FRAMEWORK
- PROJECT COST ESTIMATES
- PROJECT REPORTING FORM
- COMMUNITY ENGAGEMENT FORM



STUDY AREA BASE MAP





Existing School — Other Open Space

PARK METRICS



PARK LAND: Is there enough park land for the population?

128.2 PARK ACRES within study area

71,252 **POPULATION**

1.8 PARK ACRES PER 1,000

499.2 REGIONAL PARK ACRES within study area

REGIONAL PARK ACRES PER

The county average is 3.3 park acres per 1,000

*This section does not include the 128 acres of regional open space, nature preserves, or State and National Forest land in this Study Area.

PARK ACCESSIBILITY:

Is park land located where everyone can access it?

10%

of population living WITHIN 1/2 MILE of a park

The county average is 49% of the population living within 1/2 mile of a park

PARK PRESSURE

How much park land is available to residents in the area around each park?

Balboa Sports Center (48.76 Acres)

16.98 park acres per 1,000

Encino Community Center (1.19 Acres)

9.05 park acres per 1,000

Encino Park (4.07 Acres)

0.35 park acres per 1,000

Hjelte Sports Center (14.72 Acres)

72.5 park acres per 1,000

Lake Balboa Park (110.97 Acres)

5.6 park acres per 1,000

Libbit Park/Encino Little League (24.54 Acres)

6.22 park acres per 1,000

Los Encinos SHP (5.27 Acres)

2.21 park acres per 1,000

Sepulveda Basin Rec. Area (268.4 Acres)

16.41 park acres per 1,000

Sepulveda Garden Center (24.09 Acres)

34.93 park acres per 1,000

Tarzana Rec. Center (5.57 Acres)

0.35 park acres per 1,000

Woodley Avenue Park (119.84 Acres)

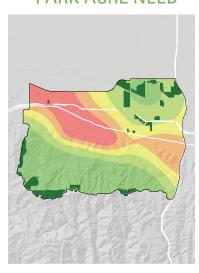
655.01 park acres per 1,000

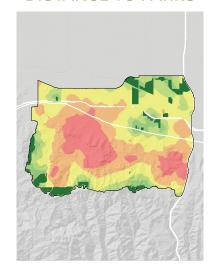
WHERE ARE PARKS MOST NEEDED?

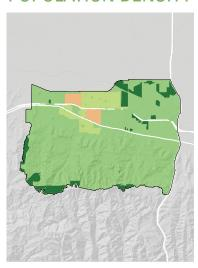
PARK ACRE NEED

DISTANCE TO PARKS +

POPULATION DENSITY

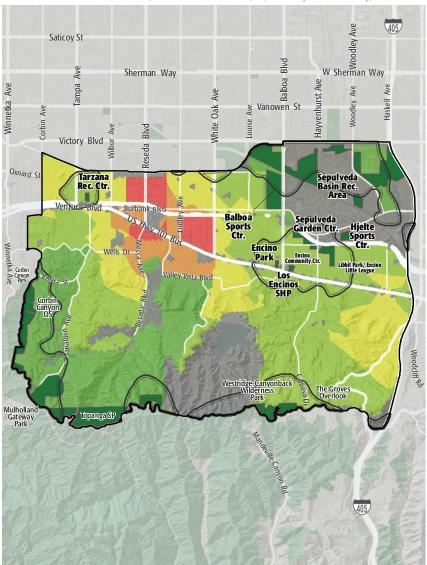






= PARK NEED

*Calculated using the following weighting: (20% x Park Acre Need) + (20% x Distance to Parks) + (60% x Population Density)



PARK NEED CATEGORY

Very High

High

Moderate

Low

Very Low

No Population

Area within 1/2 mile walk of a park

HOW MANY PEOPLE NEED PARKS?



Area

AMENITY QUANTITIES AND CONDITIONS

					Amenities															
Park Name	Condition	General Infrastructure Condition	Open Lawn/ Turf Area	Tennis Courts	Basketball Courts	Baseball Fields	Soccer Fields	Mulitpurpose Fields	Fitness Zones	Skate Parks	Picnic Shelters	Playgrounds	Swimming Pools	Splash Pads	Dog Parks	Gymnasiums	Community/Rec Centers	Senior Centers	Restrooms	Total
	Good						12					1								13
Balboa Sports Center	Fair			16	2	4										1				23
	Poor																		4	4
Encino Community	Good																			0
Center	Fair																1			1
	Poor																			0
	Good											1								1
Encino Park	Fair			2	1												1			4
	Poor																1			1
	Good																			0
Hjelte Sports Center	Fair					4													1	5
	Poor																			0
	Good					1					0	1							0	2
Lake Balboa Park	Fair										3								2	5
	Poor				_															0
Libbit Park/Encino Little	Good				<u> </u>	1														0
League	Fair				-	6														6
	Poor																			U

AMENITY CONDITIONS SUMMARY



Balboa Sports Center



Encino Community Center



Encino Park



Hjelte Sports Center



Lake Balboa Park



Libbit Park/Encino Little League

AMENITY QUANTITIES AND CONDITIONS

				Amenities																
Park Name	Condition	General Infrastructure Condition	Open Lawn/ Turf Area	Tennis Courts	Basketball Courts	Baseball Fields	Soccer Fields	Mulitpurpose Fields	Fitness Zones	Skate Parks	Picnic Shelters	Playgrounds	Swimming Pools	Splash Pads	Dog Parks	Gymnasiums	Community/Rec Centers	Senior Centers	Restrooms	Total
	Good																		1	1
Los Encinos SHP	Fair																			0
	Poor																			0
Sepulveda Basin Rec.	Good					4	1			1									1	7
Area	Fair							1	1						1			1	1	5
	Poor																		1	1
Sepulveda Garden	Good																		1	1
Center	Fair										1						1			2
	Poor																			0
	Good											1					1			2
Tarzana Rec. Center	Fair					2			1											3
	Poor																1			1
	Good								1											1
Woodley Avenue Park	Fair										1	4								1
	Poor					_	10					1							4	5
		Good		0	0	5	13	0	1	1	0	4	0	0	0	0	1	0	3	28
Totals:		Fair		18	3	16	0	0	2	0	5	0	0	0	1	0	3	0	4	55 12
		Poor		U	U	U	U	U	U	U	U	ı	U	U	U	U		U	9	12

AMENITY CONDITIONS SUMMARY



Los Encinos SHP



Sepulveda Basin Rec. Area



Sepulveda Garden Center



Tarzana Rec. Center



Woodley Avenue Park

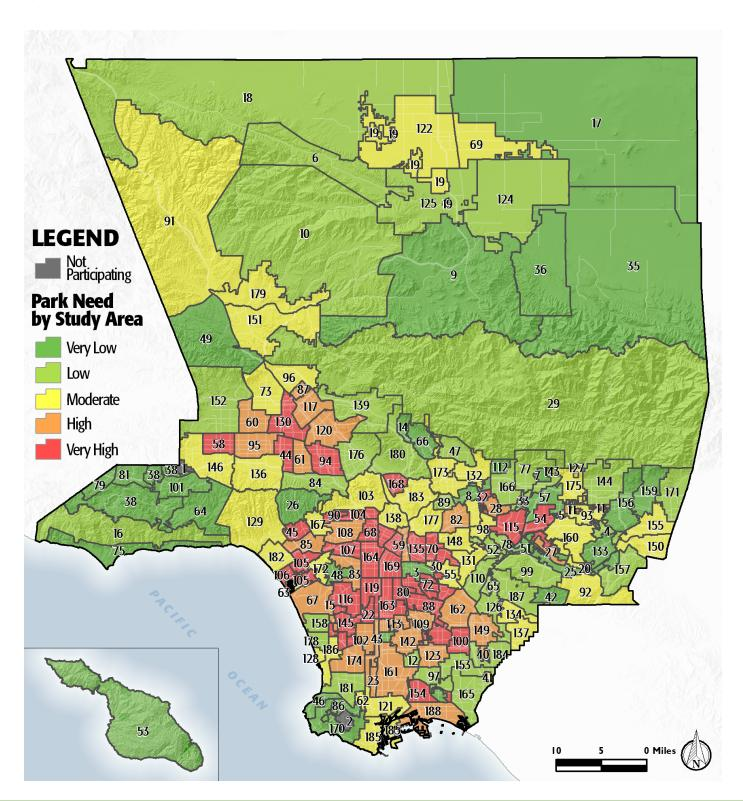
Miles of trails inside parks: 0

Miles of trails outside of parks: 0

PARK NEEDS FRAMEWORK: COUNTYWIDE ASSESSMENT OF NEED

The results of the analysis of the park metrics were used to determine an overall park need level for each Study Area. Please refer to Section 3.0 Park Needs Framework of the main report for additional information.

City of LA Encino - Tarzana (#136) has a moderate park need.



PROJECT COST ESTIMATES



Study Area: Study Area ID

City of LA Encino - Tarzana

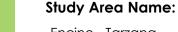
136

Prioritized Projects

	Prioritized Projects		
Project Number	Project Description		Cos
1	Replace Lighting- LED Conversion at All Parks in Study Area		\$1,396,098
2	Replace Community/Recreation Center at Encino Park		\$6,300,000
3	Repair ADA Restroom Upgrade at All Parks in Study Area		\$448,000
4	Repair ADA Walkway/Sidewalk Improvement at All Parks in Study Area	1	\$3,410,120
5-7	Build New Park in the General Vicinity of Reseda Blvd and Miranda Str	eet	\$3,762,936
	New Park Tasks: Land Acquisition Infrastructure/General Splash Pads Dog Parks	\$537,736 \$1,780,000 \$750,000 \$695,200	
8-10	Build New Park in the General Vicinity of Burbank Blvd and Lindey Ave		\$16,907,736
	New Park Tasks: Land Acquisition Infrastructure/General Community/Recreation Center Pools/Aquatic Facilities Study Area Total Costs	\$537,736 \$1,780,000 \$6,300,000 \$8,290,000	
	TOTAL COST FOR PRIORITIZED PROJECTS		\$32,224,890
	TOTAL DEFERRED MAINTENANCE*		\$55,875,688
	Replace amenities in "poor" condition Repair amenities in "fair" condition	\$15,620,000 \$40,255,688	
	GRAND TOTAL		\$88,100,578

Each Study Area prioritized 10 projects. These project lists are not intended to supersede or replace any planning documents, nor to obligate the lead agency to implement these projects. For further discussion of projects, please refer to the "Potential Park Projects and Cost Estimates" section of the report.

^{*}Does not include repairs or replacement projects listed as prioritized projects.





Encino - Tarzana

Prioritized Project Reporting Form

Please provide descriptions of the park projects prioritized during your Study Area's community engagement workshop. The details you provide will contribute to cost estimates that will be included with your projects in the final report of the LA Countywide Park Needs Assessment. Please be as specific as possible by providing all details that may have an impact on cost estimates (including quantities and acres where appropriate). Along with this form, please attach copies or scans of all voting forms presented at your engagement workshop.

Please return this form to rrobinson@parks.lacounty.gov no later than February 29, 2016

Project Name: Upgrade Security Lighting
Project Location (address, assessor's parcel number, or nearest intersection):
All Parks in Study Area
Project Type (choose one):
✓ Repairs to Existing Amenities
Add/Replace Amenities in Existing
Park Build New Park or Specialty Facility (include acreage in description)
Brief Description of Project:
All parks in Study Arealncrease and upgrade current security lighting to LED lighting.



1.



2.	Project Name: Encino Park - Replace Recreation Center
	Project Location (address, assessor's parcel number, or nearest intersection):
	16953 Ventura Blvd., Encino, CA 91316
	Project Type (choose one):
	Repairs to Existing Amenities
	Add/Replace Amenities in Existing Park
	Build New Park or Specialty Facility (include acreage in description)
	Brief Description of Project:
	Replace recreation center/community building with new recreation center building.
3.	Project Name: ADA Upgrades to Restrooms Project Location (address, assessor's parcel number, or nearest intersection):
	All Parks in Study Area
	Project Type (choose one):
	Repairs to Existing Amenities
	✓ Add/Replace Amenities in Existing Park
	Build New Park or Specialty Facility (include acreage in description)
	Brief Description of Project:
	Upgrade all restrooms in the study area to meet current ADA standards.



4.	Project Name: ADA Upgrades to Paths of Travel
	Project Location (address, assessor's parcel number, or nearest intersection):
	All Parks in Study Area
	Project Type (choose one):
	Repairs to Existing Amenities
	Add/Replace Amenities in Existing Park
	Build New Park or Specialty Facility (include acreage in description)
	Brief Description of Project:
	Upgrade all paths of travel and walkways in the study area to meet current ADA standards.
5.	Project Name: New Park
	Project Location (address, assessor's parcel number, or nearest intersection):
	General vicinity of Reseda Blvd and Miranda Street
	Project Type (choose one):
	Repairs to Existing Amenities
	Add/Replace Amenities in Existing Park
	Build New Park or Specialty Facility (include acreage in description)
	Brief Description of Project:

Acquire 1.5 acres of land for future splash pad and dog park.



6.	Project Name: New Park Project Location (address, assessor's parcel number, or nearest intersection):	
	General vicinity of Burbank Blvd and Lindey Avenue	
	Project Type (choose one):	
	Repairs to Existing Amenities	
	Add/Replace Amenities in Existing Park	
	Build New Park or Specialty Facility (include acreage in description)	
	Brief Description of Project:	
	Acquire 1.5 acres of land for future recreation center and swimming pool.	
7.	Project Name:	
	Project Location (address, assessor's parcel number, or nearest intersection):	
	Project Type (choose one):	
	Repairs to Existing Amenities	
	Add/Replace Amenities in Existing Park	
	Build New Park or Specialty Facility (include acreage in description)	
	Brief Description of Project:	



8.	Project Name: Project Location (address, assessor's parcel number, or nearest intersection):
	Project Type (choose one):
	Repairs to Existing Amenities
	Add/Replace Amenities in Existing Park
	Build New Park or Specialty Facility (include acreage in description)
	Brief Description of Project:
9.	Project Name:
	Project Location (address, assessor's parcel number, or nearest intersection):
	Project Type (choose one):
	Repairs to Existing Amenities
	Add/Replace Amenities in Existing Park
	Build New Park or Specialty Facility (include acreage in description)
	Brief Description of Project:



10. Project Name:
Project Location (address, assessor's parcel number, or nearest intersection):
Project Type (choose one):
Repairs to Existing Amenities
Add/Replace Amenities in Existing Park
Build New Park or Specialty Facility (include acreage in description)
Brief Description of Project:

If the projects reported on this form were subject to any type review process, please give a brief description of that process:

The projects listed above are not prioritized in any particular order. The projects are recommended following input from the community and the Department of Recreation and Parks' evaluation of recreational amenities.

Please return this form to rrobinson@parks.lacounty.gov no later than February 29, 2016





Community Engagement Plan

A Community Engagement Meeting must be held in each Study Area between December 1, 2015 and February 15, 2016. The meeting can be run by city staff or by a community-based organization of your choice. The meeting facilitator must attend one of three trainings. At the training, facilitators will receive all information needed to hold the meeting. To offset the cost of the Community Engagement Meeting, a \$2,500 stipend is available for each Study Area.

Please answer the questions below and return this form to Rita Robinson rrobinson@parks.lacounty.gov by October 15, 2015

Please tell us about your community engagement meeting: Date: 12/10/2015 Time: 7 PM Location: BALBOA SPORTS COMPLEX 17015 BURBANK BOULEVARD ENCINO, CA 91316
 ☑ Parking provided ☑ Accessible by public transportation What translation services (if any) will be provided? Languages: Upon Request (with 72 hour notice)
Who will be facilitating your community engagement event(s)? ☑City Staff ☑Community-Based Organization. Name of CBO:
Please provide the contact information for the primary facilitator ${\bf and}$ any secondary facilitator (if applicable) that will be attending the mandatory training. You may have a ${\bf maximum}$ of 2 peop
Name: Robert De hart Title: Recreation Supervisor Address: Address: Phone: (818)756-8060 ROB.DEHART@LACITY.ORG Email: (818)756-8060 ROB.DEHART@LACITY.ORG Email: Robert De hart Name: Title: Address: Phone: Email:
Please rank your preference for a mandatory facilitator training date. Space is limited at each training and spaces will be reserved based on the timely return of this form.
MondayNovember 16, 2015 10:00am-12:00pm Roy Anderson Recreation Center TuesdayNovember 17, 2015 6:30pm-8:30pm Los Angeles County Arboretum SaturdayNovember 21, 2015 10:00am-12:00pm San Fernando Park
Please describe how you will promote your engagement meeting (select all that apply):
 ☑ Publicly posted notice ☑ Mailers ☑ Website ☑ Social Media ☑ Canvassing ☑ Television/Radio ☑ Other
Please describe your attendance goal (# of attendees): ⁵⁰
Please provide any additional details related to your action plan for engaging the community:

The list of prioritized parks projects generated at the community engagement meeting is due to the County by February 29, 2016.