

# **City of South Gate** STUDY AREA PROFILE

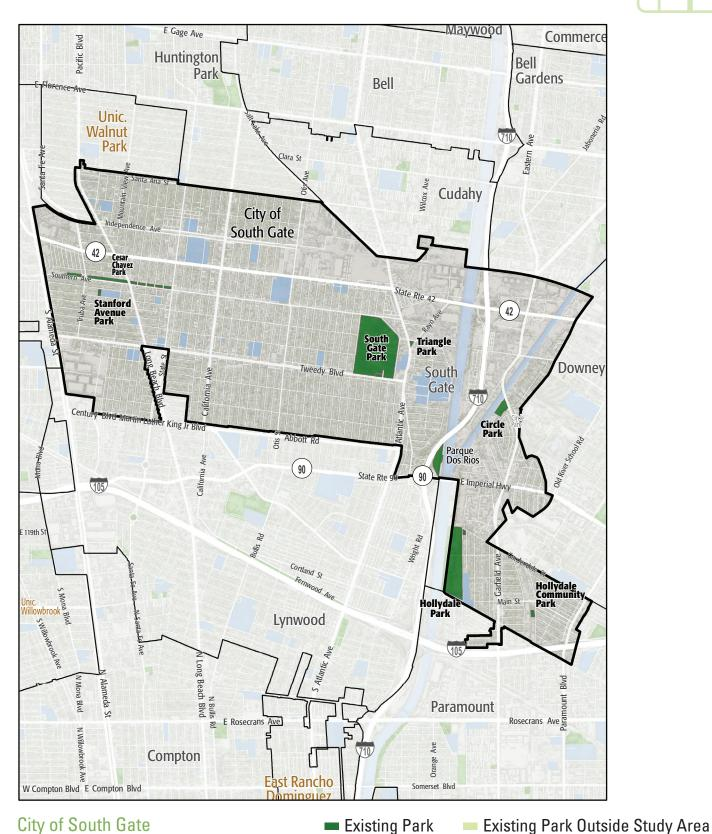
STUDY AREA ID #88

- BASE MAP
- PARK METRICS
- WHERE ARE PARKS MOST NEEDED
- AMENITY QUANTITIES AND CONDITIONS
- PARK NEEDS FRAMEWORK
- PROJECT COST ESTIMATES
- PROJECT REPORTING FORM
- COMMUNITY ENGAGEMENT FORM



### STUDY AREA BASE MAP





Existing School — Other Open Space

## **PARK METRICS**



PARK LAND: Is there enough park land for the population?

147.8 PARK ACRES within study area

96,297
POPULATION

1.5 PARK ACRES PER 1,000

The county average is 3.3 park acres per 1,000

#### **PARK ACCESSIBILITY:**

Is park land located where everyone can access it?

45%

of population living WITHIN 1/2 MILE of a park

The county average is 49% of the population living within 1/2 mile of a park

#### PARK PRESSURE

How much park land is available to residents in the area around each park?

**Cesar Chavez Park (9.88 Acres)** 

0.25 park acres per 1,000

**Hollydale Community Park (1.01 Acres)** 

0.18 park acres per 1,000

**South Gate Park (83.18 Acres)** 

3.77 park acres per 1,000

**Triangle Park (0.57 Acres)** 

0.37 park acres per 1,000

Circle Park (4.4 Acres)

1.85 park acres per 1,000

Hollydale Park (48.04 Acres)

5.92 park acres per 1,000

**Stanford Avenue Park (0.74 Acres)** 

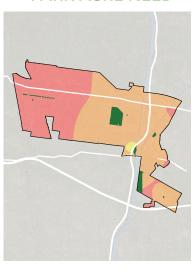
0.11 park acres per 1,000

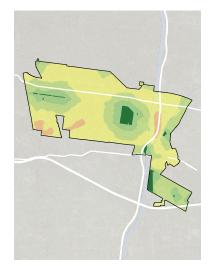
### WHERE ARE PARKS MOST NEEDED?

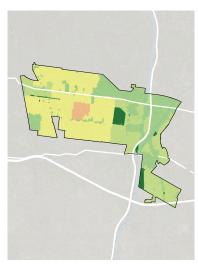
#### PARK ACRE NEED

#### DISTANCE TO PARKS

#### POPULATION DENSITY

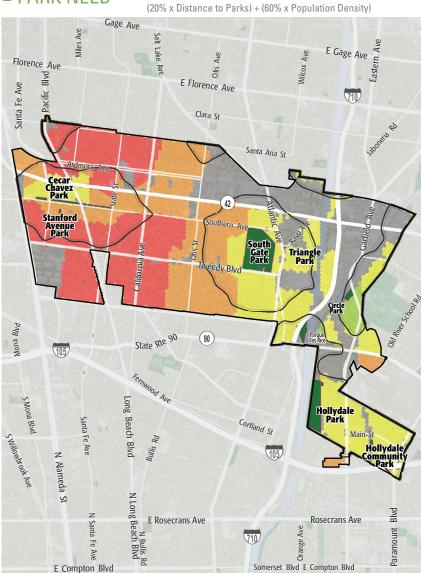






= PARK NEED

\*Calculated using the following weighting: (20% x Park Acre Need) + (20% x Distance to Parks) + (60% x Population Density)



#### PARK NEED CATEGORY

Very High

**High** 

Moderate

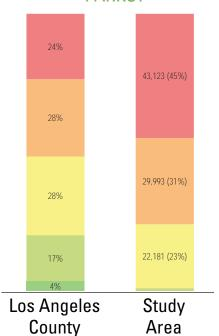
Low

Very Low

No Population

Area within 1/2 mile walk of a park

# HOW MANY PEOPLE NEED PARKS?



### **AMENITY QUANTITIES AND CONDITIONS**

				Amenities																
Park Name	Condition	General Infrastructure Condition	Open Lawn/ Turf Area	Tennis Courts	Basketball Courts	Baseball Fields	Soccer Fields	Mulitpurpose Fields	Fitness Zones	Skate Parks	Picnic Shelters	Playgrounds	Swimming Pools	Splash Pads	Dog Parks	Gymnasiums	Community/Rec Centers	Senior Centers	Restrooms	Total
	Good											1							1	2
Cesar Chavez Park	Fair								1		1	1								3
	Poor								1		1								1	3
	Good																		1	1
Circle Park	Fair				1		1					1								3
	Poor					1														1
Hollydale Community	Good																			0
Park	Fair				1	1		1			1	1					1			6
	Poor																		1	1
	Good			2							1	1			1					5
Hollydale Park	Fair				2	1	3					1							2	9
	Poor								1										_	1
	Good			6	3	4				1	1	0	1			1	1	1	5	24
South Gate Park	Fair					6					2	2					1		1	12
	Poor																1		1	2
	Good																			1
Stanford Avenue Park	Fair																			0
	Poor																			0

#### AMENITY CONDITIONS SUMMARY



Cesar Chavez Park



Circle Park



Hollydale Community Park



Hollydale Park



South Gate Park



Stanford Avenue Park

### **AMENITY QUANTITIES AND CONDITIONS**

						_					Ar	neniti	es							
Park Name	Condition	General Infrastructure Condition	Open Lawn/ Turf Area	Tennis Courts	Basketball Courts	Baseball Fields	Soccer Fields	Mulitpurpose Fields	Fitness Zones	Skate Parks	Picnic Shelters	Playgrounds	Swimming Pools	Splash Pads	Dog Parks	Gymnasiums	Community/Rec Centers	Senior Centers	Restrooms	Total
	Good																			0
Triangle Park	Fair																			0
	Poor																			0
		Good		8	3	4	0	0	0	1	2	3	1	0	1	1	1	1	7	33
Totals:		Fair		0	4	8	4	1	1	0	4	6	0	0	0	0	2	0	3	33
		Poor		0	0	1	0	0	2	0	1	0	0	0	0	0	1	0	3	8

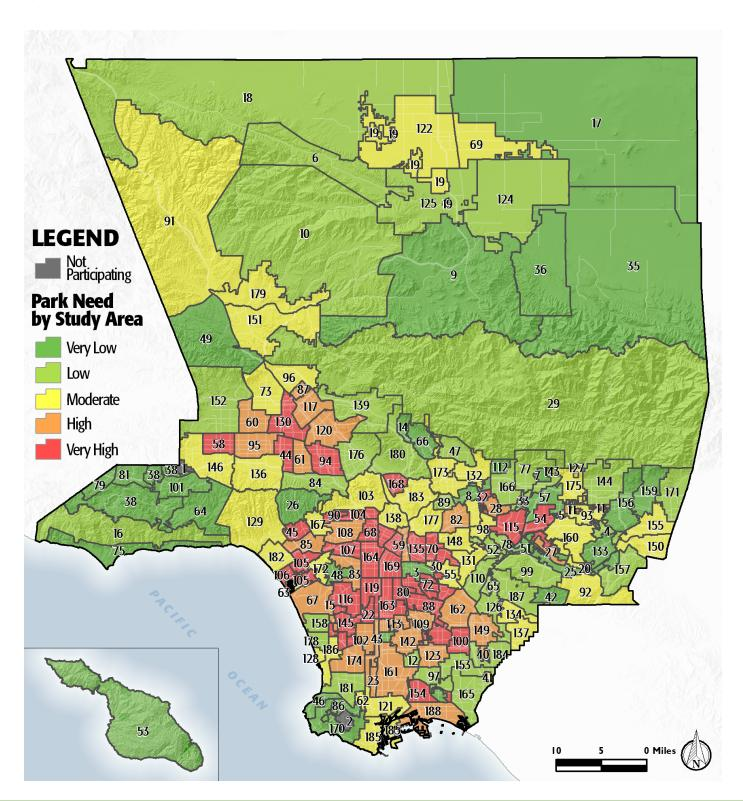
Miles of trails inside parks: 4.8

Miles of trails outside of parks: 2

# PARK NEEDS FRAMEWORK: COUNTYWIDE ASSESSMENT OF NEED

The results of the analysis of the park metrics were used to determine an overall park need level for each Study Area. Please refer to Section 3.0 Park Needs Framework of the main report for additional information.

City of South Gate (#88) has a very high park need.



# **PROJECT COST ESTIMATES**



Study Area: Study Area ID

City of South Gate

8

#### **Prioritized Projects**

	Prioritized Projects		
Project Number	Project Description		Cost
1	Add Fitness Zones at Hollydale Regional Park		\$70,000
2	Repair Equestrian Center at Hollydale Regional Park		\$158,125
3	Repair Open Space at TBD Location		\$165,000
4	Add Pools/Aquatic Facilities at Hollydale Regional Park		\$8,290,000
5-6	Build New Pocket Park in the General Vicinity of Cesar Chavez		\$1,939,870
	New Park Tasks: Infrastructure/General Generic Amenity Generic Amenity	\$780,000 \$579,935 \$579,935	
7	Repair Boy Scout Hut Area at 4900 Southern Avenue		\$1,000
8	Repair Grass Soccer at Hollydale Regional Park		\$200,000
9	Add Splash Pads at 4900 Southern Avenue		\$750,000
10	Add Playgrounds at 4900 Southern Avenue		\$500,000
	Study Area Total Costs		
	TOTAL COST FOR PRIORITIZED PROJECTS		\$12,073,995
	TOTAL DEFERRED MAINTENANCE*		\$16,996,572
	Replace amenities in "poor" condition	\$8,370,000	
	Repair amenities in "fair" condition	\$8,626,572	
	GRAND TOTAL		\$29,070,567

Each Study Area prioritized 10 projects. These project lists are not intended to supersede or replace any planning documents, nor to obligate the lead agency to implement these projects. For further discussion of projects, please refer to the "Potential Park Projects and Cost Estimates" section of the report.

<sup>\*</sup>Does not include repairs or replacement projects listed as prioritized projects.



Study Area Name:

City of South Gate

#### **Prioritized Project Reporting Form**

Please provide descriptions of the park projects prioritized during your Study Area's community engagement workshop. The details you provide will contribute to cost estimates that will be included with your projects in the final report of the LA Countywide Park Needs Assessment. Please be as specific as possible by providing all details that may have an impact on cost estimates (including quantities and acres where appropriate). Along with this form, please attach copies or scans of all voting forms presented at your engagement workshop.

Please return this form to rrobinson@parks.lacounty.gov no later than February 29, 2016

Project Name: Add Fitness Equipment-Hollydale Regional Park
Project Location (address, assessor's parcel number, or nearest intersection):
5400 Monroe Ave
Project Type (choose one):
Repairs to Existing Amenities
Add/Replace Amenities in Existing
Park Build New Park or Specialty Facility (include acreage in description)
Brief Description of Project:
Install outdoor fitness equipment at Hollydale regional park



1.

2.	Project Name: Equestrian Center-Hollydale Regional Park Project Location (address, assessor's parcel number, or nearest intersection):
	5400 Monroe Ave
	Project Type (choose one):
	Repairs to Existing Amenities
	Add/Replace Amenities in Existing Park
	Build New Park or Specialty Facility (include acreage in description)
	Brief Description of Project:
	Repair the existing facility within hollydale regional park
3.	Project Name: Open Air Park Facility
	Project Location (address, assessor's parcel number, or nearest intersection):
	To be determined
	Project Type (choose one):
	Repairs to Existing Amenities
	Add/Replace Amenities in Existing Park
	Build New Park or Specialty Facility (include acreage in description)
	Brief Description of Project:
	Rehab a facility at an existing park to offer open space to promote health and wellness for active families



4.	Project Name: Swim Stadium-Hollydale Regional Park
	Project Location (address, assessor's parcel number, or nearest intersection):
	5400 Monroe Ave
	Project Type (choose one):
	Repairs to Existing Amenities
	Add/Replace Amenities in Existing Park
	Build New Park or Specialty Facility (include acreage in description)
	Brief Description of Project:
	Add a swimming pool to Hollydale Regional Park
5.	Project Name: Cesar Chavez Park Extention
	Project Location (address, assessor's parcel number, or nearest intersection):
	2541 Southern Ave
	Project Type (choose one):
	Repairs to Existing Amenities
	Add/Replace Amenities in Existing Park
	✓ Build New Park or Specialty Facility (include acreage in description)
	Brief Description of Project:
	Extend Cesar Chavez Park from California to Atlantic. No land acquisition required.



6.	Project Name: Renovation of Boy Scout Huts
	Project Location (address, assessor's parcel number, or nearest intersection):
	49000 Southern Ave
	Project Type (choose one):
	Repairs to Existing Amenities
	Add/Replace Amenities in Existing Park
	Build New Park or Specialty Facility (include acreage in description)
	Brief Description of Project:
	This project will renovate the Boy Scout Hut area
7.	Project Name: Soccer Fields- Hollydale Regional Park
	Project Location (address, assessor's parcel number, or nearest intersection):
	5400 Monroe Ave
	Project Type (choose one):
	Repairs to Existing Amenities
	Add/Replace Amenities in Existing Park
	Build New Park or Specialty Facility (include acreage in description)
	Brief Description of Project:
	Renovate all soccer fields at Hollydale Regional Park



8.	Project Name:
	Project Location (address, assessor's parcel number, or nearest intersection):
	Project Type (choose one):
	Repairs to Existing Amenities
	Add/Replace Amenities in Existing Park
	Build New Park or Specialty Facility (include acreage in description)
	Brief Description of Project:
9.	Project Name: Swim Stadium
	Project Location (address, assessor's parcel number, or nearest intersection):
	4900 Southern Ave
	Project Type (choose one):
	Repairs to Existing Amenities
	✓ Add/Replace Amenities in Existing Park
	Build New Park or Specialty Facility (include acreage in description)
	Brief Description of Project:
	Expand the swim stadium to offer a splash pad and play area



10. Project Name:
Project Location (address, assessor's parcel number, or nearest intersection):
Project Type (choose one):
Repairs to Existing Amenities
Add/Replace Amenities in Existing Park
Build New Park or Specialty Facility (include acreage in description)
Brief Description of Project:
If the projects reported on this form were subject to any type review process, please give a brief description of that process:

Some of the projects came from a 2013 update to the City's master plan.

Please return this form to rrobinson@parks.lacounty.gov no later than February 29, 2016



Study Area: 2276



**Community Engagement Plan** 

A Community Engagement Meeting must be held in each Study Area between December 1, 2015 and February 15, 2016. The meeting can be run by city staff or by a community-based organization of your choice. The meeting facilitator must attend one of three trainings. At the training, facilitators will receive all information needed to hold the meeting. To offset the cost of the Community Engagement Meeting, a \$2,500 stipend is available for each Study Area.

Please answer the questions below and return this form to Rita Robinson rrobinson@parks.lacounty.gov by October 15, 2015

Name of the state								
Please tell us about your community engagement meeting:  Date: 01/14/2016  Time: 6 p.m.								
Location: South Gate City Hall, 8650 California Avenue, South Gate, CA 90280								
Parking provided								
Accessible by public transportation								
What translation services (if any) will be provided? Languages: Spanish								
Who will be facilitating your community engager	nent event(s)?							
☑City Staff	_							
□Community-Based Organization. Name of CB	O:							
Please provide the contact information for the primary facilitator <b>and</b> any secondary facilitator (if applicable) that will be attending the mandatory training. You may have a <b>maximum</b> of 2 people								
Name: Ian Kokot	Name:							
Title: Recreation Supervisor	Title: Address:							
Address: 4900 Southern Avenue, South Gate, CA 90280 Phone: ikokot@sogate.org	Phone:							
Email: ikokot@sogate.org	Email:							
Please rank your preference for a mandatory facilitator training date. Space is limited at each training and spaces will be reserved based on the timely return of this form.								
1 MondayNovember 16, 2015 10:00am-	12:00pm Roy Anderson Recreation Center							
2 TuesdayNovember 17, 2015 6:30pm-8	3:30pm Los Angeles County Arboretum							
3 SaturdayNovember 21, 2015 10:00am-	12:00pm San Fernando Park							
Please describe how you will promote your eng	agement meeting (select all that apply):							
☑Publicly posted notice	Canvassing							
□Mailers ☑Website	□Television/Radio □Other							
✓ Social Media	□ Omer							
Please describe your attendance goal (# of attendees): 20-40								
Please provide any additional details related to your action plan for engaging the community:								

The list of prioritized parks projects generated at the community engagement meeting is due to the County by February 29, 2016.