

Unincorporated East Los Angeles - NorthwestSTUDY AREA PROFILE

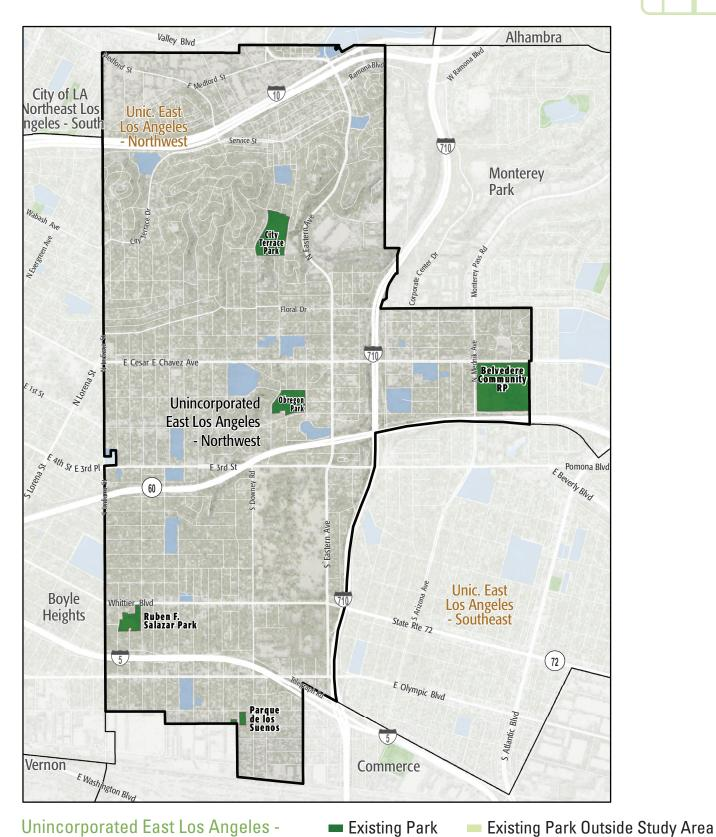
STUDY AREA ID #70

- BASE MAP
- PARK METRICS
- WHERE ARE PARKS MOST NEEDED
- AMENITY QUANTITIES AND CONDITIONS
- PARK NEEDS FRAMEWORK
- PROJECT COST ESTIMATES
- PROJECT REPORTING FORM
- COMMUNITY ENGAGEMENT FORM



STUDY AREA BASE MAP





Existing School — Other Open Space

Northwest

PARK METRICS



PARK LAND: Is there enough park land for the population?

69.8 PARK ACRES within study area

68,998 POPULATION

PARK ACRES PER 1,000

The county average is 3.3 park acres per 1,000

PARK ACCESSIBILITY:

Is park land located where everyone can access it?

45%

of population living WITHIN 1/2 MILE of a park

The county average is 49% of the population living within 1/2 mile of a park

PARK PRESSURE

How much park land is available to residents in the area around each park?

Belvedere Community Regional Park (37.07 Acres)

3.23 park acres per 1,000

City Terrace Park (15.45 Acres)

0.81 park acres per 1,000

Eugene A. Obregon Park (9.84 Acres)

0.55 park acres per 1,000

Parque de los Suenos (1.61 Acres)

0.17 park acres per 1,000

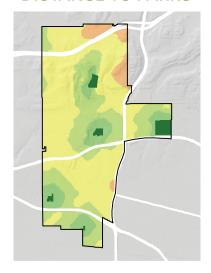
Ruben F Salazar Park (5.82 Acres)

0.3 park acres per 1,000

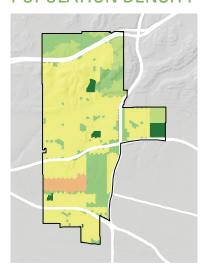
WHERE ARE PARKS MOST NEEDED?

PARK ACRE NEED

DISTANCE TO PARKS

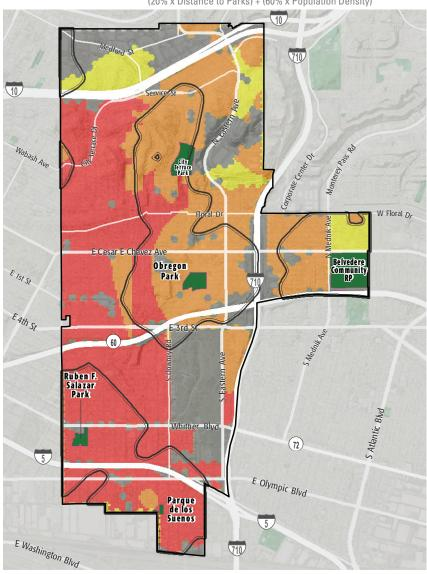


POPULATION DENSITY



= PARK NEED

*Calculated using the following weighting: (20% x Park Acre Need) + (20% x Distance to Parks) + (60% x Population Density)



PARK NEED CATEGORY



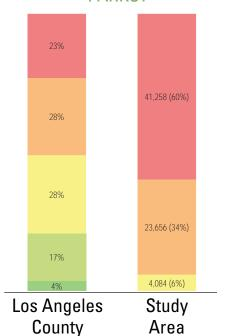
Moderate

Low Very Low

No Population

Area within 1/2 mile walk of a park

HOW MANY PEOPLE NEED PARKS?



AMENITY QUANTITIES AND CONDITIONS

				Amenities																
Park Name	Condition	General Infrastructure Condition	Open Lawn/ Turf Area	Tennis Courts	Basketball Courts	Baseball Fields	Soccer Fields	Mulitpurpose Fields	Fitness Zones	Skate Parks	Picnic Shelters	Playgrounds	Swimming Pools	Splash Pads	Dog Parks	Gymnasiums	Community/Rec Centers	Senior Centers	Restrooms	Total
Belvedere Community	Good				2								3	1						6
Regional Park	Fair			2		3			1	1	4	1					1			13
- Regional Fank	Poor						2									1			2	5
	Good										1	2				1				4
City Terrace Park	Fair			1	1	2		1					1	1			1			8
	Poor																		1	1
	Good				1											1				2
Eugene A. Obregon Park	Fair					2		2	1		1	2	1				1		1	11
	Poor																			0
	Good																			0
Parque de los Suenos	Fair				1						1	3							1	6
	Poor																			0
	Good			2								1							2	5
Ruben F Salazar Park	Fair				1	2			1		1		1			1	1	1		9
	Poor																			0
		Good		2	3	0	0	0	0	0	1	3	3	1	0	2	0	0	2	17
Totals:	Fair -			3	3	9	0	3	3	1	7	6	3	1	0	1	4	1	2	47
		Poor		0	0	0	2	0	0	0	0	0	0	0	0	1	0	0	3	6

AMENITY CONDITIONS SUMMARY



Belvedere Community Regional Park



City Terrace Park



Eugene A. Obregon Park



Parque de los Suenos



Ruben F Salazar Park

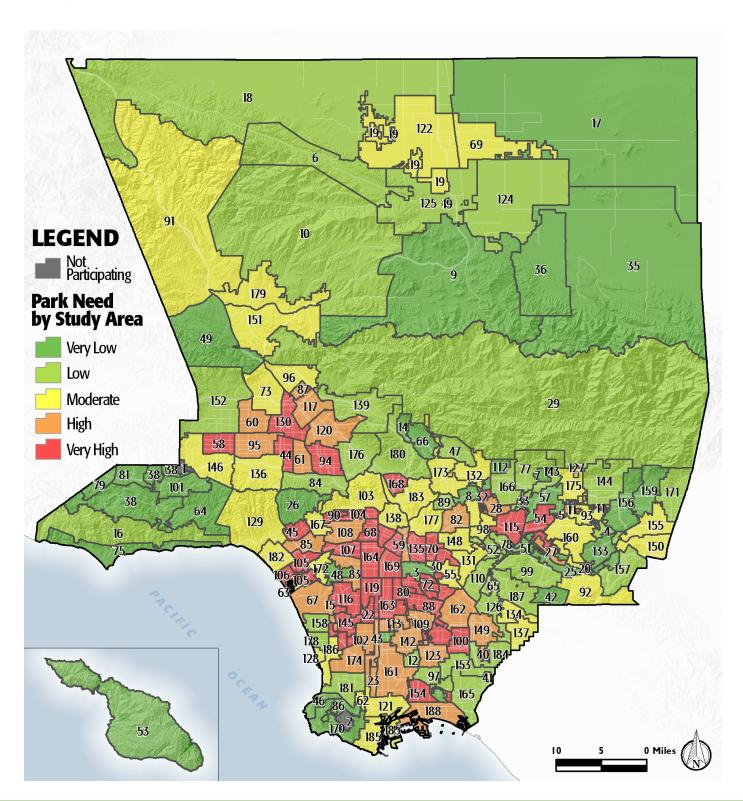
Miles of trails inside parks: 0

Miles of trails outside of parks: 0

PARK NEEDS FRAMEWORK: COUNTYWIDE ASSESSMENT OF NEED

The results of the analysis of the park metrics were used to determine an overall park need level for each Study Area. Please refer to Section 3.0 Park Needs Framework of the main report for additional information.

Unincorporated East Los Angeles - Northwest (#70) has a very high park need.



PROJECT COST ESTIMATES



Study Area: Study Area ID

Unincorporated East Los Angeles - Northwest

70

Prioritized Projects

Project Number	Project Description		Cost
1	Add Artificial Turf Soccer Fields at Belvedere Community Regional Parl	(\$4,700,000
2	Repair Field Lighting at Belvedere Community Regional Park		\$12,000
3	Repair Field Lighting at City Terrace Park		\$12,000
4	Repair Field Lighting at Eugene A. Obregon Park		\$12,000
5	Repair Field Lighting at Ruben F. Salazar Park		\$12,000
6	Repair Infrastructure/General at Belvedere Community Regional Park		\$3,735,200
7	Repair Infrastructure/General at City Terrace Park		\$1,573,000
8	Repair Infrastructure/General at valleydale Park		\$942,300
9	Repair Infrastructure/General at Ruben F. Salazar Park		\$610,000
10	Repair Gymnasium at City Terrace Park		\$1,070,000
	Study Area Total Costs		
	TOTAL COST FOR PRIORITIZED PROJECTS		\$12,678,500
	TOTAL DEFERRED MAINTENANCE*		\$40,783,049
	Replace amenities in "poor" condition	\$29,287,325	
_	Repair amenities in "fair" condition	\$11,495,724	
	GRAND TOTAL		\$53,461,549

Each Study Area prioritized 10 projects. These project lists are not intended to supersede or replace any planning documents, nor to obligate the lead agency to implement these projects. For further discussion of projects, please refer to the "Potential Park Projects and Cost Estimates" section of the report.

^{*}Does not include repairs or replacement projects listed as prioritized projects.





Uninc East LA-6167



Prioritized Project Reporting Form

Please provide descriptions of the park projects prioritized during your Study Area's community engagement workshop. The details you provide will contribute to cost estimates that will be included with your projects in the final report of the LA Countywide Park Needs Assessment. Please be as specific as possible by providing all details that may have an impact on cost estimates (including quantities and acres where appropriate). Along with this form, please attach copies or scans of all voting forms presented at your engagement workshop.

Please return this form to rrobinson@parks.lacounty.gov no later than February 29, 2016

Project Name: Soccer Fields
Project Location (address, assessor's parcel number, or nearest intersection):
Belvedere
Project Type (choose one):
Repairs to Existing Amenities
Add/Replace Amenities in Existing
Park Build New Park or Specialty Facility (include acreage in description)
Brief Description of Project:
Replace soccer fields with new synthetic fields



1.

2.	Project Name: Sports lighting
	Project Location (address, assessor's parcel number, or nearest intersection):
	Four parks
	Project Type (choose one):
	Repairs to Existing Amenities
	Add/Replace Amenities in Existing Park
	Build New Park or Specialty Facility (include acreage in description)
	Brief Description of Project:
	Repair sports lighting at 4 parks
3.	Project Name: General Park Infrastructure
	Project Location (address, assessor's parcel number, or nearest intersection):
	All parks
	Project Type (choose one):
	Repairs to Existing Amenities
	Add/Replace Amenities in Existing Park
	Build New Park or Specialty Facility (include acreage in description)
	Brief Description of Project:
	Repair all general park infrastructure in all parks (4)



1.	Project Name: Dome Complex Project Location (address, assessor's parcel number, or nearest intersection):	
	City Terrace Park	
	Project Type (choose one):	
	Repairs to Existing Amenities	
	Add/Replace Amenities in Existing Park	
	Build New Park or Specialty Facility (include acreage in description)	
	Brief Description of Project:	
	Repair dome complex	
5.	Project Name:	
	Project Location (address, assessor's parcel number, or nearest intersection):	
	Project Type (choose one):	
	Repairs to Existing Amenities	
	Add/Replace Amenities in Existing Park	
	Build New Park or Specialty Facility (include acreage in description)	
	Brief Description of Project:	



6.	Project Name: Project Location (address, assessor's parcel number, or nearest intersection):
	Project Type (choose one):
	Repairs to Existing Amenities
	Add/Replace Amenities in Existing Park
	Build New Park or Specialty Facility (include acreage in description)
	Brief Description of Project:
7.	Project Name:
	Project Location (address, assessor's parcel number, or nearest intersection):
	Project Type (choose one):
	Repairs to Existing Amenities
	Add/Replace Amenities in Existing Park
	Build New Park or Specialty Facility (include acreage in description)
	Brief Description of Project:



8.	Project Name: Project Location (address, assessor's parcel number, or nearest intersection):
	Project Type (choose one):
	Repairs to Existing Amenities
	Add/Replace Amenities in Existing Park
	Build New Park or Specialty Facility (include acreage in description)
	Brief Description of Project:
9.	Project Name:
	Project Location (address, assessor's parcel number, or nearest intersection):
	Project Type (choose one):
	Repairs to Existing Amenities
	Add/Replace Amenities in Existing Park
	Build New Park or Specialty Facility (include acreage in description)
	Brief Description of Project:



10. Project Name: Project Location (address, assessor's parcel number, or nearest intersection):
Project Type (choose one):
Repairs to Existing Amenities
Add/Replace Amenities in Existing Park
Build New Park or Specialty Facility (include acreage in description)
Brief Description of Project:
If the projects reported on this form were subject to any type review process, please give a brief description of that process:

Please return this form to rrobinson@parks.lacounty.gov no later than February 29, 2016



Community Engagement Plan

A Community Engagement Meeting must be held in each Study Area between December 1, 2015 and February 15, 2016. The meeting can be run by city staff or by a community-based organization of your choice. The meeting facilitator must attend one of three trainings. At the training, facilitators will receive all information needed to hold the meeting. To offset the cost of the Community Engagement Meeting, a \$2,500 stipend is available for each Study Area.

Please answer the questions below and return this form to Rita Robinson rrobinson@parks.lacounty.gov by October 15, 2015

rrobinson@parks.lacounty.gov by October 15, 2015						
Please tell us about your community e Date: 02/03/2016 Time: 6:00PM - 8:00PM Location: City Terrace Park, 1126 N Hazard A						
Parking providedAccessible by public transportationWhat translation services (if any) will be						
Who will be facilitating your communit ☐City Staff ☐Community-Based Organization. N						
	n for the primary facilitator and any secondary facilitator (if mandatory training. You may have a maximum of 2 people.					
Name: Keshia Sexton Title: Director of Organizina Address: 315 W. 9th Street, Los Angeles, CA 90 Phone: (213) 797- 6546 Email: KSexton@10nlt.org	Name: Alina Bokde Title: Executive Director Address: 315 W. 9th Street, Suite 950, LA 90016 Phone: (213) 572-0191 Email: abokde a lant. org					
Please rank your preference for a man training and spaces will be reserved be	datory facilitator training date. Space is limited at each ased on the timely return of this form.					
2 TuesdayNovember 17, 2015	10:00am-12:00pm Roy Anderson Recreation Center 6:30pm-8:30pm Los Angeles County Arboretum 10:00am-12:00pm San Fernando Park					
Please describe how you will promote	e your engagement meeting (select all that apply):					
✓ Publicly posted notice✓ Mailers✓ Website✓ Social Media	☑ Canvassing☑ Television/Radio☑ Other					
Please describe your attendance goal	(# of attendees): 100					
Please provide any additional details re	elated to your action plan for engaging the community:					
See attached community engagement plan.						

The list of prioritized parks projects generated at the community engagement meeting is due to the

County by February 29, 2016.



LA Neighborhood Land Trust Community Engagement Plan

East Los Angeles (northwest)
Wednesday, February 3, 2016
6:00 PM – 8: 00 PM

City Terrace Park, 1126 N Hazard Ave, Los Angeles, CA 90063

The goal of our outreach is to get as many residents as possible to attend and participate in the community meeting to be held in East Los Angeles. Our attendance target is to recruit a diverse representation of 100 community residents and key stakeholders to participate in the meeting. Community outreach will be conducted October 15 through January 2016, right up to the scheduled public meeting.

Outreach Goals:

- 1. Mobilize at least 100 residents, business leaders, and other stakeholders to the Park Needs Assessment meeting in January 2016.
- 2. Engage thousands of residents through direct (door to door, business, etc.) and indirect outreach strategies to distribute flyers, and provide basic information about the Parks Needs Assessment (PNA) from October 2015 to January 2016.
- 3. Develop an Asset Map that will identify key organizations, businesses, churches, schools, transportation hubs and other high traffic areas to conduct the various outreach activities listed below.

The Land Trust plan will include the following outreach strategies:

1. Holiday Outreach Strategy

Staff will distribute meeting flyers, post banners, and have an informational booth at events organized to celebrate the following special events/holidays:

- Día de Los Muertos, November 1
- Veterans Day, November 11
- Thanksgiving, November 26
- Christmas, December 25
- Other Holiday Events as identified by DPR staff

Staff will coordinate with DPR on Holiday events to insure that they are staffed to promote the community meeting. If there are Toys for Tots or other holiday events, we will also insure that we hand out information. Staff will also ask residents to sign up to receive

315 West 9th Street, Suite 950 • Los Angeles, CA 90015

Phone: 213-572-0188 • Fax: 213-572-0192 • Email: info@lanlt.org

www.lanlt.org



ongoing news about the PNA. We will follow up with residents by phone and email to mobilize them to meetings.

2. Community Groups Strategy

Staff will attend meetings held by the following community groups to promote and invite them to the community meeting (list not all inclusive):

- Eastmont Community Garden
- East LA Community Corporation
- Inner City Struggle
- East LA Community College Student Association
- Eastyard Communities for Environmental Justice
- Best Start Compton- East LA
- East LA Resident Association
- City of Terrace Sports Association
- Alma Family Services
- Boys & Girls Club of East LA

Staff will distribute flyers at the meetings, provide extra copies of the flyer for distribution to others, and provide basic information about the Parks Needs Assessment. Staff will also ask residents to pledge to attend the PNA community meeting in January 2016. Land Trust will follow up with residents by phone and email to mobilize them to meetings.

3. Park User Groups Strategy

Staff will coordinate with DPR to conduct outreach to park users to the meeting:

- Participants in sports leagues (i.e. basketball, soccer, dance, etc.);
- Academic programs:
- Seniors; and
- Parents of children in Tiny Tot programs.
- Youth and young adults
- Bicycle Clubs (coordinate with LACBC)

Staff will work with DPR to distribute flyers, provide basic information about the Parks Needs Assessment and ask park residents to sign up to receive ongoing news about the PNA. Land Trust will follow-up with residents by phone and email to mobilize them to meetings.



4. Coordination with County Supervisor Field Offices and other County Departments

The Land Trust will coordinate with County Supervisor Hilda Solis' Field Offices and County Departments to reach out to their contacts and ask residents to participate in the community meeting. This will include providing flyers to the Field Offices and other Departments, as well as having an information booth at events hosted by them. We will also distribute meeting flyers at libraries and Public Health field offices.

The Land Trust will also request support from the Communications Staff at Supervisor Hilda Solis office to send an emails to his constituents in the area, place the announcement in the newsletter as well as post the event flyer on the website and on various social media sites.

In addition to social media sites, the Land Trust will ask Supervisor Hilda Solis to record a robo call phone message that we will use to call homes in this study area three days before the meeting.

5. Social Media/Website/Newsletters

Staff will coordinate with the DPR Public Information Office to provide information about the Needs Assessment and community meeting via: the Department of Parks and Recreation website, Twitter account, Facebook page, and Department/Agency newsletters. Information about the meeting will be posted a minimum of 30 days prior to the meeting date.

The Land Trust will also post the event flyer on our social media sites including Facebook, Instagram, and Twitter. We have a total of 4,000 followers on our social media sites.

6. Communications Outreach

Staff will develop banners to place in high visible areas promoting the meeting, such as libraries, parks and transportation hubs. We will also explore local media outlets to see if we can add a PSA or an ad in the local newspaper.

7. Door To Door Outreach

The Land Trust will do door to door outreach to distribute flyers, provide basic information about the Parks Needs Assessment, and ask residents to pledge that they will attend the upcoming community meeting in January. The door to door outreach



will take place from November to January leading up to the meeting. This outreach will also generate a list of potential participants for the meeting.

8. Community Engagement at Key Gathering Areas

The Land Trust will identify key areas, like public transportation stops, grocery stores/markets, schools, faith-based organizations, recreational facilities, laundromats, and other destination points to distribute flyers, provide basic information about the Parks Needs Assessment, and ask residents to pledge to attend upcoming meeting.

9. Business Outreach

The Land Trust will reach out to local chambers and other business associations to distribute flyers, provide basic information about the Parks Needs Assessment, as well as ask business owners to pledge to attend the community meeting. Key businesses to target will be identified in our Asset Map.

10. Phone Banking and Robo Call

The Land Trust will call County Departments, community based organizations, other key stakeholders and residents three weeks before the event. We will track RSVPs. The Land Trust will explore the financial feasibility of doing a Robo call three days prior to the meeting to a select area within the study area.

Budget**

Public Meeting (e.g. refreshments, food, paper/plastic goods)	\$ 500
Marketing materials (e.g. flyer reproduction, pledge card, banner, robo call)	\$1,500
Child care, transportation, translation and other logistical support for the meeting	\$1,000
TOTAL	\$2,500

Notes:

315 West 9th Street, Suite 950 • Los Angeles, CA 90015

Phone: 213-572-0188 • Fax: 213-572-0192 • Email: info@lanlt.org

www.lanlt.org



**Budget numbers are approximate
**Land Trust staff will provide Spanish translation a child's play area and limited transportation options.

315 West 9th Street, Suite 950 • Los Angeles, CA 90015

Phone: 213-572-0188 • Fax: 213-572-0192 • Email: info@lanlt.org

www.lanlt.org