

Unincorporated Sunrise Village - South San Gabriel - Whittier Narrows STUDY AREA PROFILE

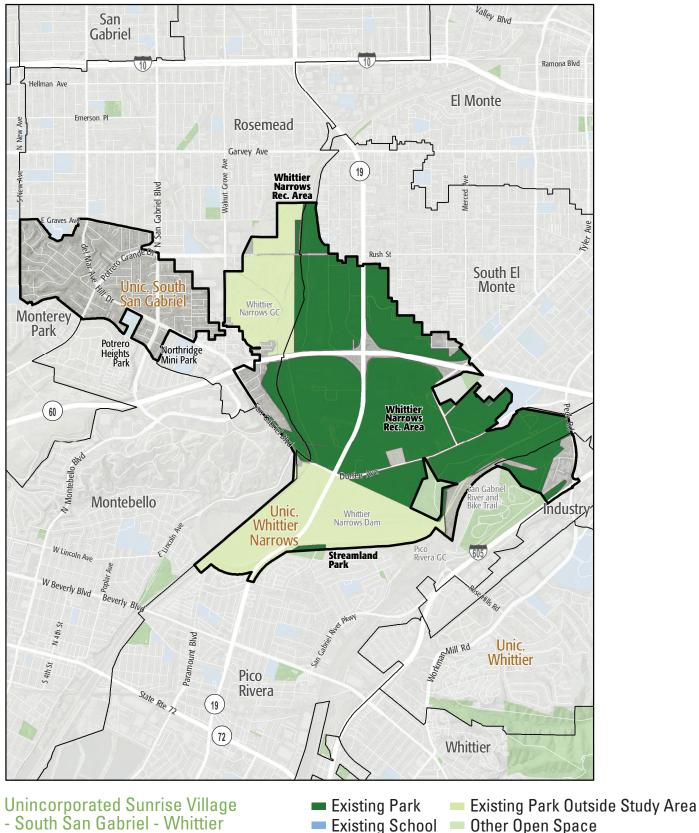
STUDY AREA ID #52

- BASE MAP
- PARK METRICS
- WHERE ARE PARKS MOST NEEDED
- AMENITY QUANTITIES AND CONDITIONS
- PARK NEEDS FRAMEWORK
- PROJECT COST ESTIMATES
- PROJECT REPORTING FORM
- COMMUNITY ENGAGEMENT FORM



STUDY AREA BASE MAP





Narrows

Los Angeles Countywide Comprehensive Park & Recreation Needs Assessment

PARK METRICS



PARK LAND: Is there enough park land for the population?

ΡΟΡΙΙΙ ΑΤΙΟΝ

91.4

q

51.2 PARK ACRES within study area

1,418.20 REGIONAL PARK ACRES within study area

The county average is 3.3 park acres per 1,000

PARK ACCESSIBILITY: Is park land located where everyone can access it? of population living WITHIN 1/2 MILE of a park

PARK ACRES PER 1.000

The county average is 49% of the population living within 1/2 mile of a park

PARK PRESSURE

How much park land is available to residents in the area around each park?

Streamland Park (14.1 Acres) 6.06 park acres per 1,000

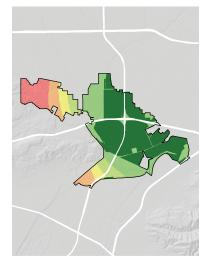
Whittier Narrows Rec. Area (37.09 Acres) 305.86 park acres per 1,000

Whittier Narrows Rec. Area (1,418.23 Acres)

437.96 park acres per 1,000

WHERE ARE PARKS MOST NEEDED?

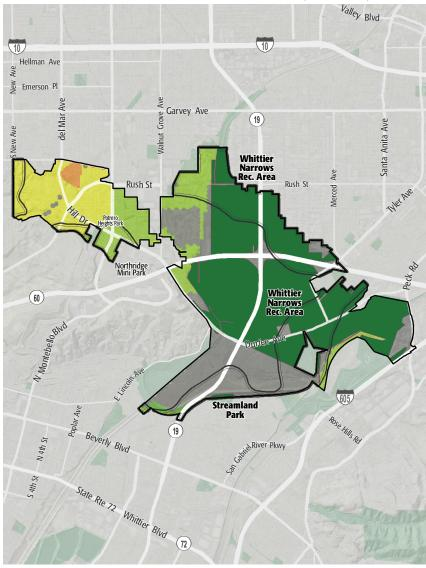
PARK ACRE NEED



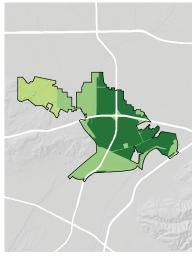
+ DISTANCE TO PARKS

= PARK NEED

*Calculated using the following weighting: (20% x Park Acre Need) + (20% x Distance to Parks) + (60% x Population Density)



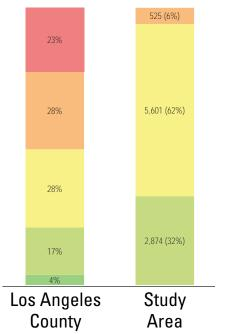
+ POPULATION DENSITY



PARK NEED CATEGORY



HOW MANY PEOPLE NEED PARKS?



AMENITY QUANTITIES AND CONDITIONS

| | | | | Amenities | | | | | | | | | | | | | | | | |
|--|-----------|-------------------------------------|----------------------|---------------|-------------------|-----------------|---------------|---------------------|---------------|-------------|-----------------|-------------|----------------|-------------|-----------|------------|-----------------------|----------------|-----------|-------|
| Park Name | Condition | General Infrastructure Condition | Open Lawn/ Turf Area | Tennis Courts | Basketball Courts | Baseball Fields | Soccer Fields | Mulitpurpose Fields | Fitness Zones | Skate Parks | Picnic Shelters | Playgrounds | Swimming Pools | Splash Pads | Dog Parks | Gymnasiums | Community/Rec Centers | Senior Centers | Restrooms | Total |
| | Good | | | | 2 | 2 | | | | | | 1 | | | | | | | | 5 |
| Streamland Park | Fair | | | | | | | | | | 2 | | | | | | | | 2 | 4 |
| | Poor | | | | | | | | | | | | | | | | | | | 0 |
| M/bittion Norroux Doo | Good | | | 1 | 1 | 1 | | 1 | 1 | | 3 | 3 | | | 1 | | | | | 12 |
| Whittier Narrows Rec. Area | Fair | | | | | | 2 | | | | | | | | | | | | | 2 |
| Aita | Poor | | | | | | 8 | | | | | | | | | | | | | 8 |
| Whittion Narrows | Good | | | | | | 1 | | | | 4 | | | | | | | | 11 | 16 |
| Whittier Narrows Recreation Area Totals: | Fair | | | 16 | | 1 | | | | | 8 | | | | | | | | 11 | 36 |
| | Poor | | | | | 5 | | | 2 | | 5 | 11 | | | | | | | 5 | 28 |
| | Good | | 1 | 3 | 3 | 1 | 1 | 1 | 0 | 7 | 4 | 0 | 0 | 1 | 0 | 0 | 0 | 11 | 33 | |
| | | Fair | | 16 | 0 | 1 | 2 | 0 | 0 | 0 | 10 | 0 | 0 | 0 | 0 | 0 | 0 | 0 | 13 | 42 |
| | | Poor | | 0 | 0 | 5 | 8 | 0 | 2 | 0 | 5 | 11 | 0 | 0 | 0 | 0 | 0 | 0 | 5 | 36 |

AMENITY CONDITIONS SUMMARY



Streamland Park



Whittier Narrows Rec. Area



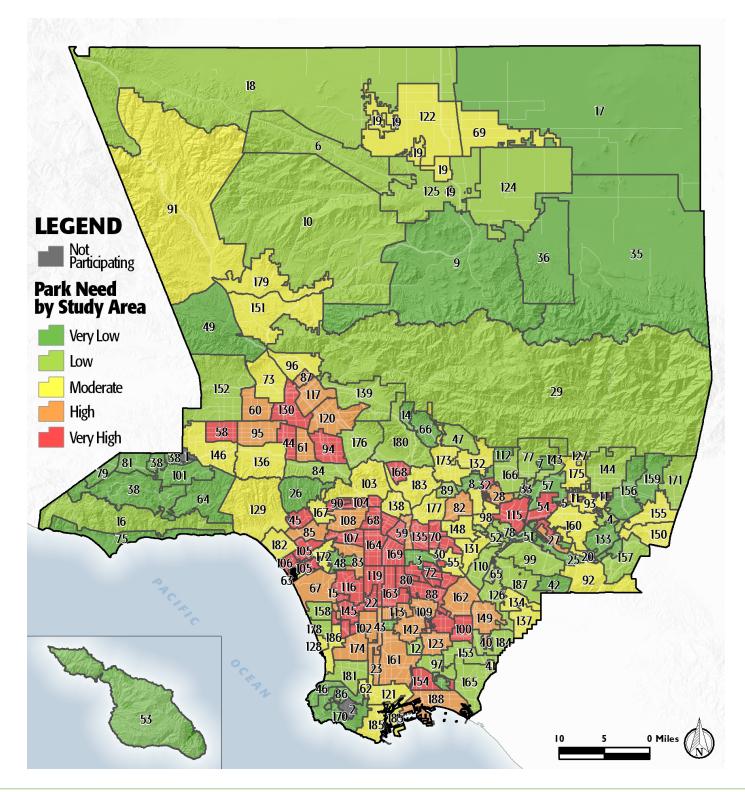
Recreation Area

Miles of trails inside parks:5Miles of trails outside of parks:0.4

PARK NEEDS FRAMEWORK: COUNTYWIDE ASSESSMENT OF NEED

The results of the analysis of the park metrics were used to determine an overall park need level for each Study Area. Please refer to Section 3.0 Park Needs Framework of the main report for additional information.

Unincorporated Sunrise Village - South San Gabriel - Whittier Narrows (#52) has a low park need.



PROJECT COST ESTIMATES

Study Area:

Unincorporated Sunrise Village - South San Gabriel -Whittier Narrows

| | Prioritized Projects | | |
|----------------|---|--|---------------|
| Project Number | Project Description | | Cost |
| 1-5 | Build New Community Park | | \$27,448,295 |
| | New Park Tasks: Land Acquisition Infrastructure/General Dog Parks Fitness Zones Skate Parks Track (for running/walking) | \$20,238,095 \$5,280,000 \$695,200 \$70,000 \$775,000 \$390,000 | |
| 6-8 | Build New Community Park | | \$26,118,095 |
| | New Park Tasks: Land Acquisition Trails Infrastructure/General Picnic Shelters | \$20,238,095 \$350,000 \$5,280,000 \$250,000 | |
| 9 | Repair Community Garden at Whittier Narrows - Legg Lake | | \$60,000 |
| 10 | Add Rubberized paths at Potrero Heights Park | | \$507,000 |
| | Study Area Total Costs | | |
| | TOTAL COST FOR PRIORITIZED PROJECTS | | \$54,133,391 |
| | TOTAL DEFERRED MAINTENANCE* | | \$286,871,126 |
| | Replace amenities in "poor" condition Repair amenities in "fair" condition | \$226,784,461 \$60,086,665 | |
| | GRAND TOTAL | | \$341,004,516 |

Each Study Area prioritized 10 projects. These project lists are not intended to supersede or replace any planning documents, nor to obligate the lead agency to implement these projects. For further discussion of projects, please refer to the "Potential Park Projects and Cost Estimates" section of the report.

*Does not include repairs or replacement projects listed as prioritized projects.



52

Study Area ID



Study Area Name:

Unincorporated Sunrise Village - South San Gabriel - Whittier Narrows 7187

Prioritized Project Reporting Form

Please provide descriptions of the park projects prioritized during your Study Area's community engagement workshop. The details you provide will contribute to cost estimates that will be included with your projects in the final report of the LA Countywide Park Needs Assessment. Please be as specific as possible by providing all details that may have an impact on cost estimates (including quantities and acres where appropriate). Along with this form, please attach copies or scans of all voting forms presented at your engagement workshop.

Please return this form to robinson@parks.lacounty.gov no later than February 29, 2016

1. Project Name: New Park

Project Location (address, assessor's parcel number, or nearest intersection):

tbd

Project Type (choose one):



Repairs to Existing Amenities



Add/Replace Amenities in Existing



Park Build New Park or Specialty Facility (include acreage in description)

Brief Description of Project:

New park with dog park, walking track, fitness zone, skate park



2. Project Name: Trails

Project Location (address, assessor's parcel number, or nearest intersection):

tbd

Project Type (choose one):



Repairs to Existing Amenities



Add/Replace Amenities in Existing Park



Build New Park or Specialty Facility (include acreage in description)

Brief Description of Project:

Add new trail system: Trailhead and multi-use trail with lighting, separate trails and connections for walking, jogging, and biking

3. Project Name: Community garden

Project Location (address, assessor's parcel number, or nearest intersection):

Whittier Narrows-Legg Lake

Project Type (choose one):



Repairs to Existing Amenities



Add/Replace Amenities in Existing Park



Build New Park or Specialty Facility (include acreage in description)

Brief Description of Project:

Repair community gardens



4. Project Name: Walking tracks

Project Location (address, assessor's parcel number, or nearest intersection):

Potrero Heights Park

Project Type (choose one):



Repairs to Existing Amenities



Add/Replace Amenities in Existing Park

Build New Park or Specialty Facility (include acreage in description)

Brief Description of Project:

Add ruberized walking tracks with security lighting

5. Project Name:

Project Location (address, assessor's parcel number, or nearest intersection):

Project Type (choose one):



Repairs to Existing Amenities



Add/Replace Amenities in Existing Park



Build New Park or Specialty Facility (include acreage in description)

Brief Description of Project:



6. Project Name:

Project Location (address, assessor's parcel number, or nearest intersection):

Project Type (choose one):

Repairs to Existing Amenities



Add/Replace Amenities in Existing Park

Build New Park or Specialty Facility (include acreage in description)

Brief Description of Project:

7. Project Name:

Project Location (address, assessor's parcel number, or nearest intersection):

Project Type (choose one):



Repairs to Existing Amenities



Add/Replace Amenities in Existing Park



Build New Park or Specialty Facility (include acreage in description)

Brief Description of Project:



8. Project Name:

Project Location (address, assessor's parcel number, or nearest intersection):

Project Type (choose one):

Repairs to Existing Amenities



Add/Replace Amenities in Existing Park

Build New Park or Specialty Facility (include acreage in description)

Brief Description of Project:

9. Project Name:

Project Location (address, assessor's parcel number, or nearest intersection):

Project Type (choose one):



Repairs to Existing Amenities



Add/Replace Amenities in Existing Park



Build New Park or Specialty Facility (include acreage in description)

Brief Description of Project:



10. Project Name:

Project Location (address, assessor's parcel number, or nearest intersection):

Project Type (choose one):

Repairs to Existing Amenities



Add/Replace Amenities in Existing Park

Build New Park or Specialty Facility (include acreage in description)

Brief Description of Project:

If the projects reported on this form were subject to any type review process, please give a brief description of that process:

> Please return this form to rrobinson@parks.lacounty.gov no later than February 29, 2016





Community Engagement Plan

A Community Engagement Meeting must be held in each Study Area between December 1, 2015 and February 15, 2016. The meeting can be run by city staff or by a community-based organization of your choice. The meeting facilitator must attend one of three trainings. At the training, facilitators will receive all information needed to hold the meeting. To offset the cost of the Community Engagement Meeting, a \$2,500 stipend is available for each Study Area.

Please answer the questions below and return this form to Rita Robinson rrobinson@parks.lacounty.gov by October 15, 2015

Please tell us about your community engagement meeting: Date: 01/26/2015 Time: 6:00 pm - 8:00 pm Location: Potrero Heights Elementary, 8026 E. Hill Drive, S. San Gabriel, CA 91770

- Parking provided
- Accessible by public transportation

What translation services (if any) will be provided? Languages: Spanish

Who will be facilitating your community engagement event(s)?

□City Staff

Community-Based Organization. Name of CBO: Bike San Gabriel Valley/Day One

Please provide the contact information for the primary facilitator **and** any secondary facilitator (if applicable) that will be attending the mandatory training. You may have a **maximum** of 2 people.

Name: Christy Zamani Title: Executive Director Address: 175 N. Euclid Ave. Pasadena, CA. 91101 Phone: christy@goDayOne.org Email: christy@goDayOne.org Name: Andrew Funa Yip Title: BikeSGV Proaram Coordinator Address: 10900 Mulhall Street, El Monte, CA 91731 Phone: 10900 Mulhall Street, El Monte, CA 91731 Email: 10900 Mulhall Street, El Monte, CA 91731

Please rank your preference for a mandatory facilitator training date. Space is limited at each training and spaces will be reserved based on the timely return of this form.

| 3 | MondayNovember 16, 2015 | 10:00am-12:00pm | Roy Anderson Recreation Center |
|---|-------------------------|---------------------|--------------------------------|
| 0 | | 10.000111 12.000111 | |

- 1 Tuesday--November 17, 2015 6:30pm-8:30pm Los Angeles County Arboretum
- 2 Saturday--November 21, 2015 10:00am-12:00pm San Fernando Park

Please describe how you will promote your engagement meeting (select all that apply):

| Publicly posted notice | Canvassing |
|------------------------|------------------|
| Mailers | Television/Radio |
| W ebsite | ☐ Other |
| Social Media | |

Please describe your attendance goal (# of attendees): ¹⁰⁰

Please provide any additional details related to your action plan for engaging the community:

Attached

The list of prioritized parks projects generated at the community engagement meeting is due to the County by February 29, 2016.