

Unincorporated Bassett - West Puente ValleySTUDY AREA PROFILE

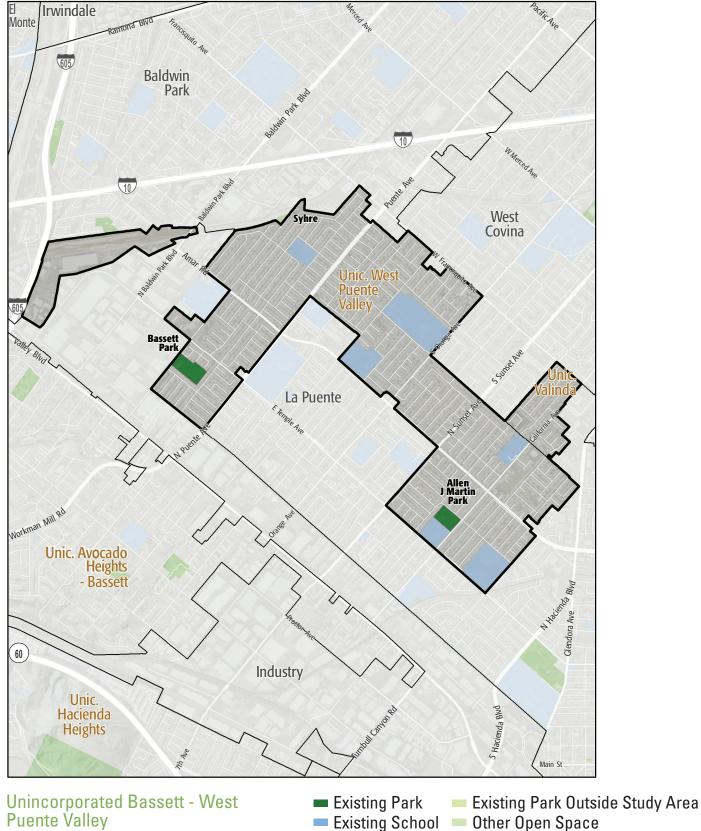
STUDY AREA ID #50

- BASE MAP
- PARK METRICS
- WHERE ARE PARKS MOST NEEDED
- AMENITY QUANTITIES AND CONDITIONS
- PARK NEEDS FRAMEWORK
- PROJECT COST ESTIMATES
- PROJECT REPORTING FORM
- COMMUNITY ENGAGEMENT FORM



STUDY AREA BASE MAP





PARK METRICS



PARK LAND: Is there enough park land for the population?

PARK ACRES within study area

24,163 POPULATION

PARK ACRES PER 1,000

The county average is 3.3 park acres per 1,000

PARK ACCESSIBILITY:

Is park land located where everyone can access it?

40%

of population living WITHIN 1/2 MILE of a park

The county average is 49% of the population living within 1/2 mile of a park

PARK PRESSURE

How much park land is available to residents in the area around each park?

Allen J. Martin Park (6.82 Acres)

0.31 park acres per 1,000

Bassett Park (9.79 Acres)

1.09 park acres per 1,000

Syhre Park (1.37 Acres)

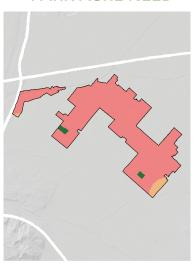
0.07 park acres per 1,000

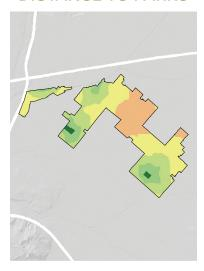
WHERE ARE PARKS MOST NEEDED?

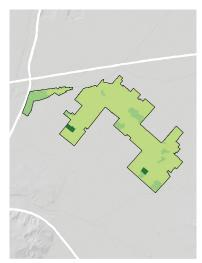
PARK ACRE NEED

DISTANCE TO PARKS

POPULATION DENSITY

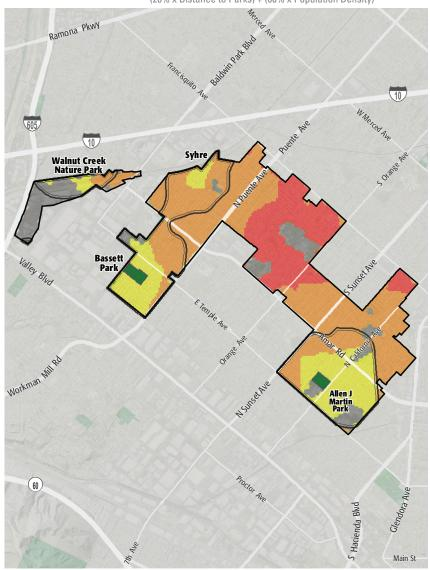






= PARK NEED

*Calculated using the following weighting: (20% x Park Acre Need) + (20% x Distance to Parks) + (60% x Population Density)



PARK NEED CATEGORY

Very High

High

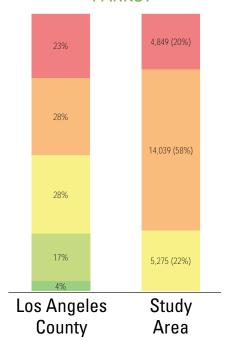
Moderate
Low

Very Low

No Population

Area within 1/2 mile walk of a park

HOW MANY PEOPLE NEED PARKS?



AMENITY QUANTITIES AND CONDITIONS

				Amenities																
Park Name	Condition	General Infrastructure Condition	Open Lawn/ Turf Area	Tennis Courts	Basketball Courts	Baseball Fields	Soccer Fields	Mulitpurpose Fields	Fitness Zones	Skate Parks	Picnic Shelters	Playgrounds	Swimming Pools	Splash Pads	Dog Parks	Gymnasiums	Community/Rec Centers	Senior Centers	Restrooms	Total
	Good								1			1								2
Allen J. Martin Park	Fair				1	1					1			1			1		2	7
	Poor																			0
	Good									1						1				2
Bassett Park	Fair				1						2	3		1			1	1	2	11
	Poor						2	1												3
	Good																			0
Syhre Park	Fair					1													1	2
	Poor																			0
		Good		0	0	0	0	0	1	1	0	1	0	0	0	1	0	0	0	4
Totals:		Fair		0	2	2	0	0	0	0	3	3	0	2	0	0	2	1	5	20
		Poor		0	0	0	2	1	0	0	0	0	0	0	0	0	0	0	0	3

AMENITY CONDITIONS SUMMARY







Allen J. Martin Park

Bassett Park

Syhre Park

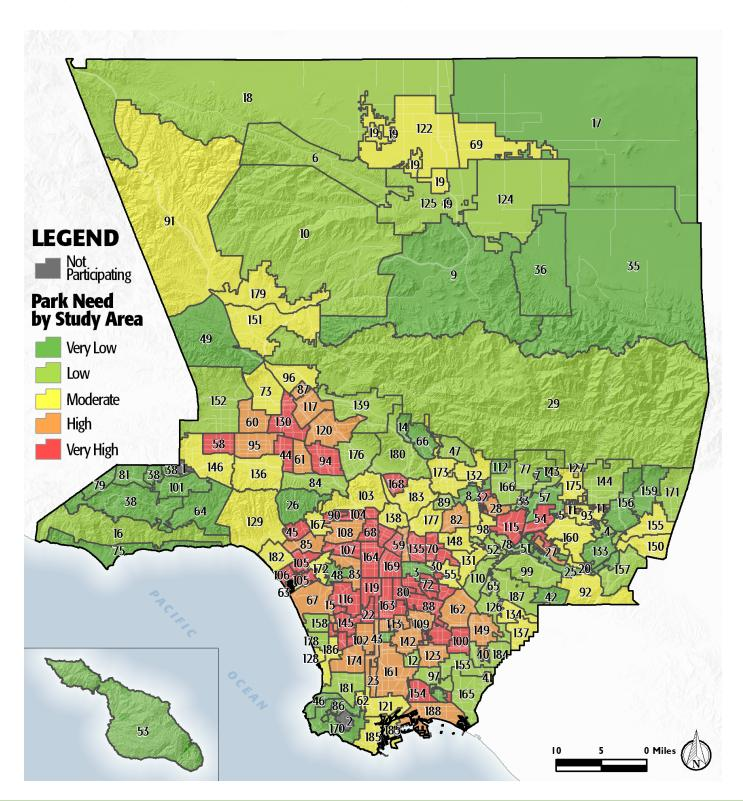
Miles of trails inside parks: 0

Miles of trails outside of parks: 0

PARK NEEDS FRAMEWORK: COUNTYWIDE ASSESSMENT OF NEED

The results of the analysis of the park metrics were used to determine an overall park need level for each Study Area. Please refer to Section 3.0 Park Needs Framework of the main report for additional information.

Unincorporated Bassett - West Puente Valley (#50) has a very high park need.



PROJECT COST ESTIMATES



50

Study Area: Study Area ID

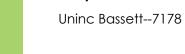
Unincorporated Bassett - West Puente Valley

Prioritized Projects

	Prioritized Projects		
Project Number	Project Description		Cos
1	Repair Senior Center at Bassett Park		\$1,320,000
2	Repair Community/Recreation Center at Allen Martin Park		\$630,000
3-6	Build New Community Park		\$21,590,247
	New Park Tasks: Land Acquisition Infrastructure/General Baseball Fields Grass Soccer Pools/Aquatic Facilities	\$6,080,247 \$5,280,000 \$940,000 \$1,000,000 \$8,290,000	
7	Repair Infrastructure/General at Bassett Park		\$1,006,700
8	Repair Infrastructure/General at Allen Martin Park		\$710,200
9	Add Trails at Bassett Park		\$350,000
10	Add Trails at Allen Martin Park		\$350,000
	Study Area Total Costs		
	TOTAL COST FOR PRIORITIZED PROJECTS		\$25,957,147
	TOTAL DEFERRED MAINTENANCE*		\$4,951,856
	Replace amenities in "poor" condition	\$3,387,125	
	Repair amenities in "fair" condition	\$1,564,731	
	GRAND TOTAL		\$30,909,003

Each Study Area prioritized 10 projects. These project lists are not intended to supersede or replace any planning documents, nor to obligate the lead agency to implement these projects. For further discussion of projects, please refer to the "Potential Park Projects and Cost Estimates" section of the report.

^{*}Does not include repairs or replacement projects listed as prioritized projects.





Prioritized Project Reporting Form

Please provide descriptions of the park projects prioritized during your Study Area's community engagement workshop. The details you provide will contribute to cost estimates that will be included with your projects in the final report of the LA Countywide Park Needs Assessment. Please be as specific as possible by providing all details that may have an impact on cost estimates (including quantities and acres where appropriate). Along with this form, please attach copies or scans of all voting forms presented at your engagement workshop.

Please return this form to rrobinson@parks.lacounty.gov no later than February 29, 2016

Project Name: Senior Center
Project Location (address, assessor's parcel number, or nearest intersection):
Bassett
Project Type (choose one):
✓ Repairs to Existing Amenities
Add/Replace Amenities in Existing
Park Build New Park or Specialty Facility (include acreage in description
Brief Description of Project:
Repair senior center courtyard, marquee, lighting, phone charging, and restrooms



1.

2.	Project Name: Community Center
	Project Location (address, assessor's parcel number, or nearest intersection):
	Allen Martin
	Project Type (choose one):
	Repairs to Existing Amenities
	Add/Replace Amenities in Existing Park
	Build New Park or Specialty Facility (include acreage in description)
	Brief Description of Project:
	Repair community center courtyard, marquee, lighting, phone charging
3.	Project Name: Sports complex
	Project Location (address, assessor's parcel number, or nearest intersection):
	TBD
	Project Type (choose one):
	Repairs to Existing Amenities
	Add/Replace Amenities in Existing Park
	Build New Park or Specialty Facility (include acreage in description)
	Brief Description of Project:
	Build new multi-purpose sports complex including soccer and baseball fields and aquatic center



4.	Project Name: General Park Infrastructure
	Project Location (address, assessor's parcel number, or nearest intersection):
	Bassett
	Project Type (choose one):
	Repairs to Existing Amenities
	Add/Replace Amenities in Existing Park
	Build New Park or Specialty Facility (include acreage in description)
	Brief Description of Project:
	Repair all general park infrastructure
5.	Project Name: General Park Infrastructure
	Project Location (address, assessor's parcel number, or nearest intersection):
	Allen Martin
	Project Type (choose one):
	✓ Repairs to Existing Amenities
	Add/Replace Amenities in Existing Park
	Build New Park or Specialty Facility (include acreage in description)
	Brief Description of Project:
	Repair all general park infrastructure



6.	Project Name: Multi-purpose trails					
	Project Location (address, assessor's parcel number, or nearest intersection):					
	Bassett					
	Project Type (choose one):					
	Repairs to Existing Amenities					
	Add/Replace Amenities in Existing Park					
	Build New Park or Specialty Facility (include acreage in description)					
	Brief Description of Project:					
	Add multi-purpose trails around park perimeter					
7.	Project Name: Multi-purpose trails					
	Project Location (address, assessor's parcel number, or nearest intersection):					
	Allen Martin					
	Project Type (choose one):					
	Repairs to Existing Amenities					
	Add/Replace Amenities in Existing Park					
	Build New Park or Specialty Facility (include acreage in description)					
	Brief Description of Project:					
	Add multi-purpose trails around park perimeter					



8.	Project Name: Project Location (address, assessor's parcel number, or nearest intersection):
	Project Type (choose one):
	Repairs to Existing Amenities
	Add/Replace Amenities in Existing Park
	Build New Park or Specialty Facility (include acreage in description)
	Brief Description of Project:
9.	Project Name:
	Project Location (address, assessor's parcel number, or nearest intersection):
	Project Type (choose one):
	Repairs to Existing Amenities
	Add/Replace Amenities in Existing Park
	Build New Park or Specialty Facility (include acreage in description)
	Brief Description of Project:



10. Project Name: Project Location (address, assessor's parcel number, or nearest intersection):
Project Type (choose one):
Repairs to Existing Amenities
Add/Replace Amenities in Existing Park
Build New Park or Specialty Facility (include acreage in description)
Brief Description of Project:
If the projects reported on this form were subject to any type review process, please give a brief description of that process:

Please return this form to rrobinson@parks.lacounty.gov no later than February 29, 2016

Community Engagement Plan

A Community Engagement Meeting must be held in each Study Area between December 1, 2015 and February 15, 2016. The meeting can be run by city staff or by a community-based organization of your choice. The meeting facilitator must attend one of three trainings. At the training, facilitators will receive all information needed to hold the meeting. To offset the cost of the Community Engagement Meeting, a \$2,500 stipend is available for each Study Area.

Please answer the questions below and return this form to Rita Robinson rrobinson@parks.lacounty.gov by October 15, 2015

Date: Time: Locat 🗹 P	e tell us about your community en 01/14/2015 5:30 pm - 7:30 pm ion: Bassett Park, 510 Vineland Avenue, l Parking provided Accessible by public transportatio	.a Puente, CA 9174		j:
What	translation services (if any) will be	e provided? Lar	ngua	ges: Spanish
	vill be facilitating your community	engagement (ever	nt(s)?
	ry Staff ommunity-Based Organization. No	ame of CBO: Bike	e San	Gabriel Valley/Day One
	·			ilitator and any secondary facilitator (if You may have a maximum of 2 people
Title: 1 Addre Phone	E: Christy Zamani Executive Director PSS: 175 N. Euclid Ave. Pasadena, CA. 911 Christy@goDayOne.org christy@goDayOne.org	Title 01 Ad Pho	e: B Idres one:	Andrew Funa Yip ikeSGV Program Coordinator S: 10900 Mulhall Street, El Monte, CA 91731 10900 Mulhall Street, El Monte, CA 91731 10900 Mulhall Street, El Monte, CA 91731
	e rank your preference for a mand ng and spaces will be reserved bo	•		ining date. Space is limited at each eturn of this form.
3 1 2	MondayNovember 16, 2015 TuesdayNovember 17, 2015 SaturdayNovember 21, 2015	6:30pm-8:30pr	η	Roy Anderson Recreation Center Los Angeles County Arboretum San Fernando Park
Pleas	se describe how you will promote	your engagem	nent	meeting (select all that apply):
	☑ Publicly posted notice☑ Mailers☑ Website☑ Social Media	ΠTe		assing sion/Radio
Please	e describe your attendance goal	(# of attendee	s): 10	00
Please	e provide any additional details re	elated to your c	actio	n plan for engaging the community:
Attach	ed			

The list of prioritized parks projects generated at the community engagement meeting is due to the County by February 29, 2016.